TOWN OF MILFORD

Office of Community Development Planning • Zoning • Building Safety • Code Enforcement • Health Economic Development • Active Projects

Administrative Review

Date: October 15, 2021

To: Jason Plourde, Chair, Zoning Board of Adjustment

From: Lincoln Daley, Community Development Director

- Subject:Case #2021-24 Bryan Entrekin and Deborah Carroll, Tax Map 26, Lot 54, 79 Amherst
Street. Variance Application for relief from the Milford Zoning Ordinance, Article V, Section
5.02 to allow the conversion of an existing two-family to a three-family residence in the
Residential 'A' District.
- 1. Existing Conditions:
 - a. The subject property is approximately .53 acres (23,087 square feet) with more than 173 linear feet of frontage on Amherst Street and an additional 132 linear feet on Chestnut Street. The surrounding neighborhood contains a mixture of single, two-family, and multi-family residences.
 - b. The corner property is partially developed and contains a 7,720 gross square foot two-family, 6 bedroom residence located on the northeast portion of the property. The property contains a 10 space parking lot (approx.) on the northwest portion of the property accessed on Amherst Street and secondary parking area accessed on Chestnut Street. The southern portion of the property has remained forested and undeveloped.
 - c. The property is serviced by municipal water and waste water.
 - d. Access to the property is by way of two curb cuts located on Amherst Street and second on Chestnut Street.
- 2. The applicant proposes to convert the existing two-family structure to a three-family residence. Minimal improvements are being proposed to the exterior of the residential building. The majority of changes to convert the two-family to a three-family will be internal. See attached existing and floor layout plan.
- 3. Pursuant to Section 5.02 Residential A District a three-family residence is not a permitted use in the district. The intent of the Residence A District is to provide for low-density or low-intensity uses, primarily single-family residential on individual lots. The proposed use requires a Variance for relief from the referenced section of the Zoning Ordinance.
- 4. The applicant appeared before the Board in 2009 and was granted a Variance to convert the single-family residence with an approved accessory dwelling unit to a two-family residence. Attached, please find the decision for Case #21-09.
- 5. As depicted in the Neighborhood Use Analysis tax map below, the subject property directly abuts or is in close proximity to a number of existing two- and multi-family residential uses. See attached Tax Map Use Map.

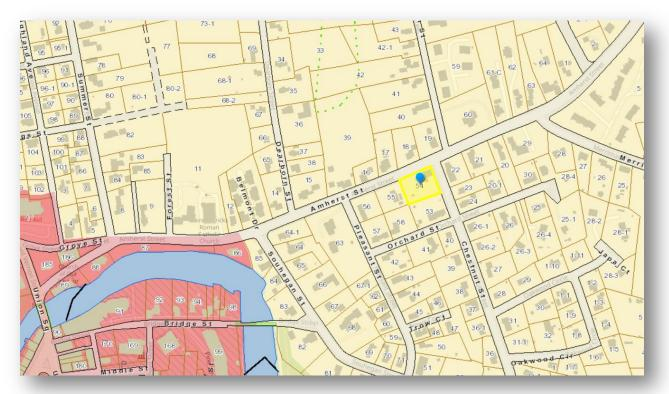


Aerial Photos of Subject Property:



Town Hall – 1 Union Square – Milford, NH 03055-4240 – (603) 249-0620 – FAX (603) 673-2273 website: www.milford.nh.gov

Zoning Tax Map:



Zoning District

Residential A Zoning District – Commercial Zoning District –



Street Photos of Subject Property



Town Hall – 1 Union Square – Milford, NH 03055-4240 – (603) 249-0620 – FAX (603) 673-2273 website: www.milford.nh.gov

Street Photos of Subject Property (Continued)





Town Hall – 1 Union Square – Milford, NH 03055-4240 – (603) 249-0620 – FAX (603) 673-2273 website: www.milford.nh.gov

Street Photos of Subject Property (Continued)





Town Hall – 1 Union Square – Milford, NH 03055-4240 – (603) 249-0620 – FAX (603) 673-2273 website: www.milford.nh.gov

Street Photos of Subject Property (Continued)





| ZBA Application | TOWN OF MILFORD RECEIVED | it Received: | | |
|--|-----------------------------|--|-------------------------|--|
| MILFORD ZONING BOARD OF ADJUSTMENT | SEP 162021 | Case Number: $2071-7$ | 4 | |
| | | Date Complete: Hearing Date: | 2/ | |
| PROPERTY INFORMATION | PBZBAOffice | Decision Date: | | |
| Street Address: 79 Awherst St. | | Decision: | | |
| Tax Map / Parcel #: 26/54 Lot Size: .53 | acre | APP 20210482 | | |
| PROPERTY CURRENTLY USED AS | | Zoning District (check one): | | |
| Two-family dwelling (effective | 🖬 Residence A | | | |
| | | 🖵 Residence B 🛛 📮 Residence R | | |
| | | Commercial | | |
| <i>If the application involves multiple lots with different owners copies of this page.</i> | r, attach additional | Limited Commercial Industrial | | |
| PROPERTY OWNER | | □ Integrated Commercial-Industrial | | |
| Name: Bryan Entrekin & Deborah Ca | rroll | Integrated Commercial- | industrial-2 | |
| Address: 26 W. Hollis Rd. | | | 17 - 17 - 19 L | |
| City/State/Zip: Hollis, NH 03049 | | Overlay District (check any | that apply): | |
| Phone: (603) 321-5978 | | General West Elm Street Overlay | Y | |
| Email: dace oco. net | | Nashua/Elm Street Over | rlay | |
| | | 🖵 Commerce & Communi | ty Overlay | |
| | | 📮 Open Space & Conserva | ition | |
| The applicant is the person who is making this proposal on b | | Wetlands Conservation | | |
| the owner or a third party. This is usually the same as the property might be a tenant, someone who plans to purchase the prop | | Groundwater Protection | | |
| lawyer, etc. If the applicant is the same as the owner, just check "Same as owner" | | Floodplain Managemen | t | |
| and leave the rest of this section blank. | | | | |
| APPLICANT/REPRESENTATIVE | | APPLICATION FEES | | |
| M SAME AS OWNER | | Application Fee: | \$75.00 | |
| Name: | | Abutters Fee: \$4 x_8° | 32.UD | |
| Address: | | Amount received: | 107.00 | |
| City/State/Zip: | | Date Received: | = 1359 | |
| Email: | | Check Cash | | |
| Phone: () Cell: () | | | | |
| The undersigned property owner(s) hereby authorize(s) the filing agree to comply with all code requirements applicable to Multiple and | | THE FEES ASSOCIATED WITH THIS A DO NOT APPLY TO ANY OTHER FEES FOR APPROVAL OF THIS PROJECT. IMPACT, BUILDING AND OTHER FEI | s required Planning, | |
| | | | | |

Town Hall • 1 Union Sq, Milford, NH 03055 • Phone: 603-249-0620 • www.milford.nh.gov



ZBA Application – Variance MILFORD ZONING BOARD OF ADJUSTMENT

| All the second sec | Date Received: |
|--|--|
| PROPERTY INFORMATION | Case Number: |
| | Application #: |
| Street Address: 79 Amherst Street, Milford, NH 03055 | Date Complete: |
| Tax Map / Parcel #: 26 / 54 | Hearing Date: |
| A Variance is a use which is not permitted by the Zoning Ordinance. Approval from the Zoning Board of Adjustment is required to allow any use or deviation | Decision Date: |
| from the Zoning Ordinance. Please work with the Zoning Administrator to make | Decision: |
| sure your application is complete and you know what will be required of you at the hearing. | |
| What section of the Zoning Ordinance are you asking to be varied? | |
| Article <u>V</u> Section <u>5.02.1</u> | |
| Describe the variance you are requesting under the above section of the Ordinance. | |
| In 2015, we obtained the Town's approval/variance granted for this property's | |
| Use to change from Single-Family to a 2-unit multi-family. | |
| Today, we seek to increasee the number of units in the | |
| building to 3 total units | |
| | |
| General Criteria Section 10.01 | |
| Explain how the proposal meets the following conditions per New Hampshire RSA | 674:33.1 |
| Granting the Variance would not be contrary to the public interest because: We are keeping with the current physical characteristics of the neighborhood. Fu (increase 2 units to 3 units) is similar to other multi-family buildings in the neighbor complete fire sprinkler system which minimizes Life Safety issues. | rther, the Use we are seeking hood. This building is protected by a |
| 2. If the Variance were granted, the spirit of the ordinance would be observed because. The neighborhood buildings have similar density patterns (see attached color-code the existing 4,277 square feet with interior partitions to accommodate a 3rd unit. The number of bedrooms in the building (bedrooms total 9 existing and will remain at 9 | d map). We would re-demising here would be not net increase in the |
| Granting the Variance would do substantial justice because: It will bring this large property in line with other buildings of similar size & use in the | |
| 4. Granting the Variance would not diminish the value of surrounding properties beca There will be no physical changes to the exterior of the building nor the lot. Curren a re-demise of interior only. There is ample existing parking on the property so the (parking spots total 9 existing and will remain at 9 which exceeds the required 6 sp | t facade will be maintained. This is re will be no change to the lot. |
| 5. Unnecessary Hardship: | |
| This section is the central portion of your argument and is the critical factor that the Zoning E determine what is unique to your property and not generally applicable to other properties in | |
| | |

| COLUMN DE LA COLUMN | Provide and the second se | | | | |
|---------------------|--|---|---|--------------|--|
| | | | | ILFORD ED | |
| | SEP | 1 | 6 | 2021 | |
| PB | ZBA | ٩ | | _Office | |

1



i.

ZBA Application – Variance MILFORD ZONING BOARD OF ADJUSTMENT

| A. Owing to special conditions of the property th | nat distinguish it fro | m other | properties in | the area; | denial d | of the V | ariance |
|---|------------------------|---------|---------------|-----------|----------|----------|---------|
| would result in unnecessary hardship because | e: | | | | | | |

No fair and substantial relationship exists between the general public purposes of the ordinance provision and the specific application of that provision to the property because :

In 2015, we obtained approval from Town to go from a Single-Family dwelling to a 2-unit multi-family. We are now requesting approval for 3 total units in the building. It remains consistent with other buildings in the neighborhood.

AND

ii. The proposed use is a reasonable one because:

The interior re-demise of the building to accommodate a 3rd unit is minimal and not out the norm for the existing neighborhood. The total number of bedrooms does not increase with this re-demise - it remains as existing - therefore minimizing any change to the density in the neighborhood. Existing parking and green space will also remain constant with the re-demise to 3 units as ample off-street parking already exists.

(B) Explain how, if the criteria in paragraph (A) are not established, an unnecessary hardship will be deemed to exist if, and only if, owing to special conditions of the property that distinguish it from other properties in the area, the property cannot be reasonably used in strict conformance with the Ordinance, and a Variance is therefore necessary to enable a reasonable use of it:

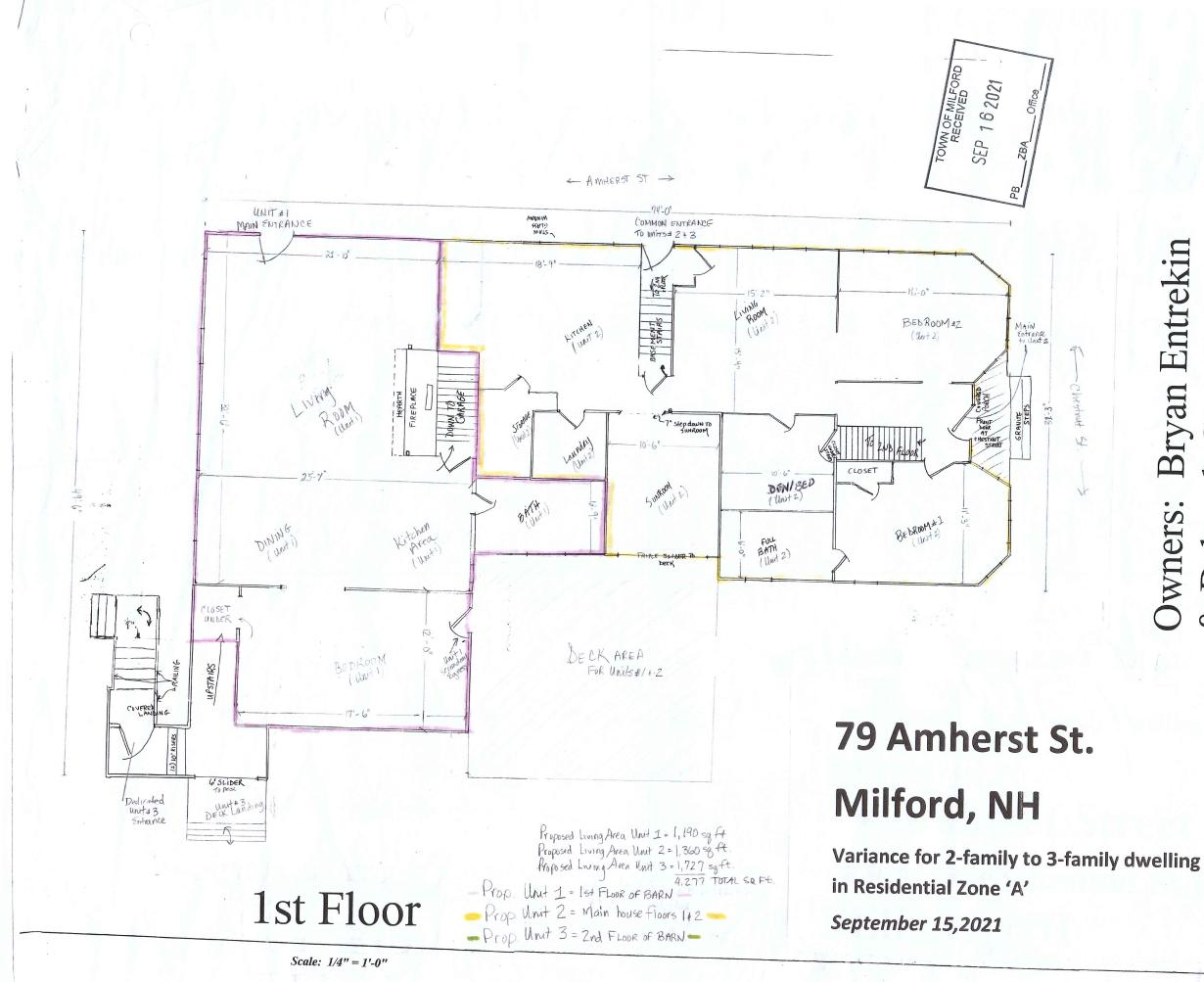
(C) Not withstanding paragraph (B) above, a Variance may be granted without finding a hardship arising from the terms of the Zoning Ordinance when reasonable accommodations are necessary to allow a person or persons with a recognized **physical disability** to reside in or regularly use the premises, provided that:

1. The Variance requested under this paragraph shall be in harmony with the general purpose and intent of the Zoning Ordinance because:

| | TOWN OF MILFO RECEIVED | RD | |
|---|---------------------------|----|--|
| | SEP 16202 | 21 | |
| In addition, Variances may have extra criteria that must be met. This includes, but is not limited to: 6.03.5 Floodplain Management: The criteria for evaluation is listed in 6.03.5:B General Conditions and the a are listed in 6.03.5:C. If your project is covered by this regulation, include your answers to the required criter referenced Section of the Milford Zoning Ordinance as an attachment under Section 3 C. of this application. | ria as specified in the | e | |
| ATTACHMENTS – additional information may be needed to help the Zoning Board of Adjustment fully understand your petition. A. A plan of the property and all buildings, drawn to scale, is required. | | | |

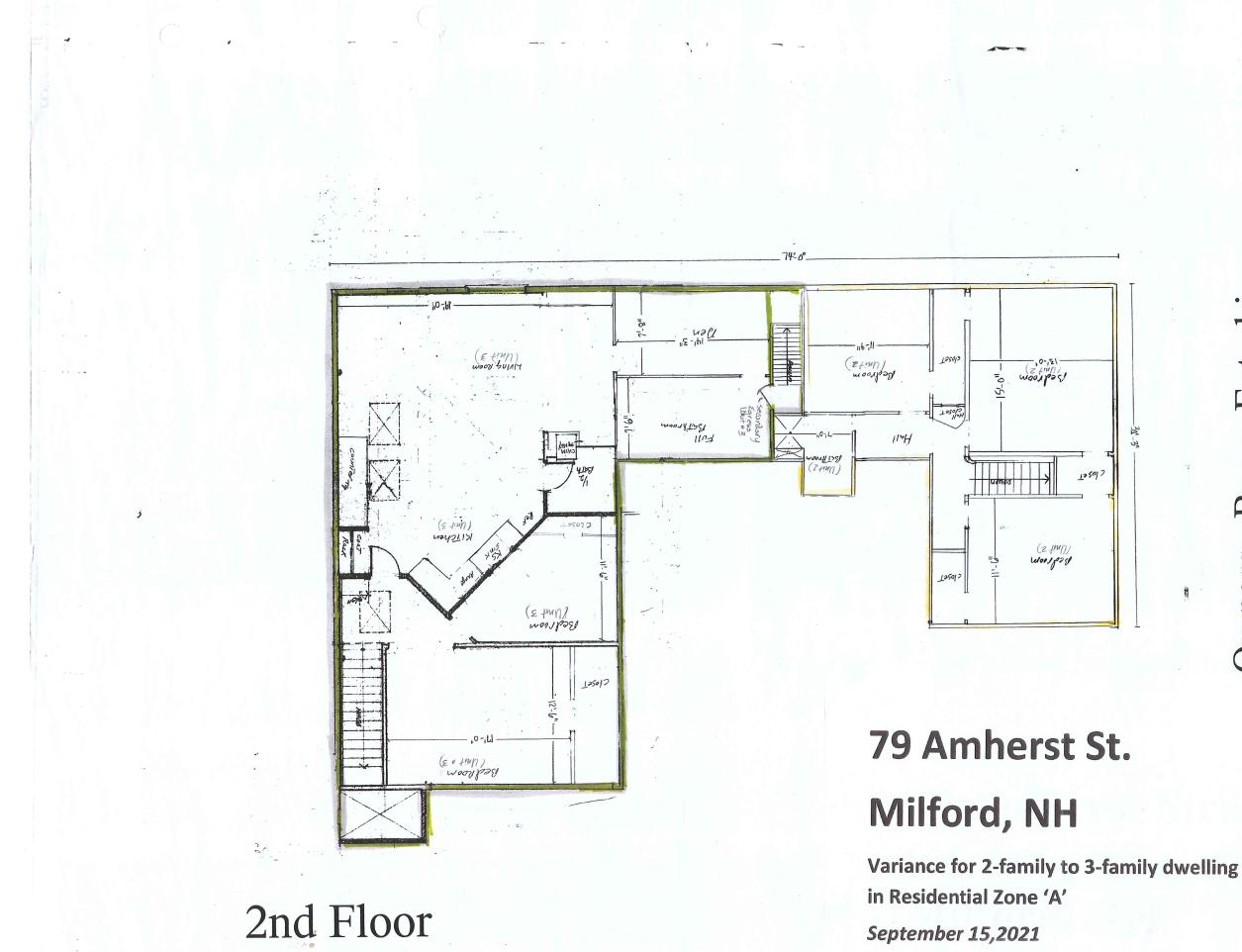
B. A Building Permit Application as needed (to be determined by the building official.)

C. Additional explanations, justification, abutters' statements, letters, etc.



Owners: Bryan Entrekin Carroll & Deborah

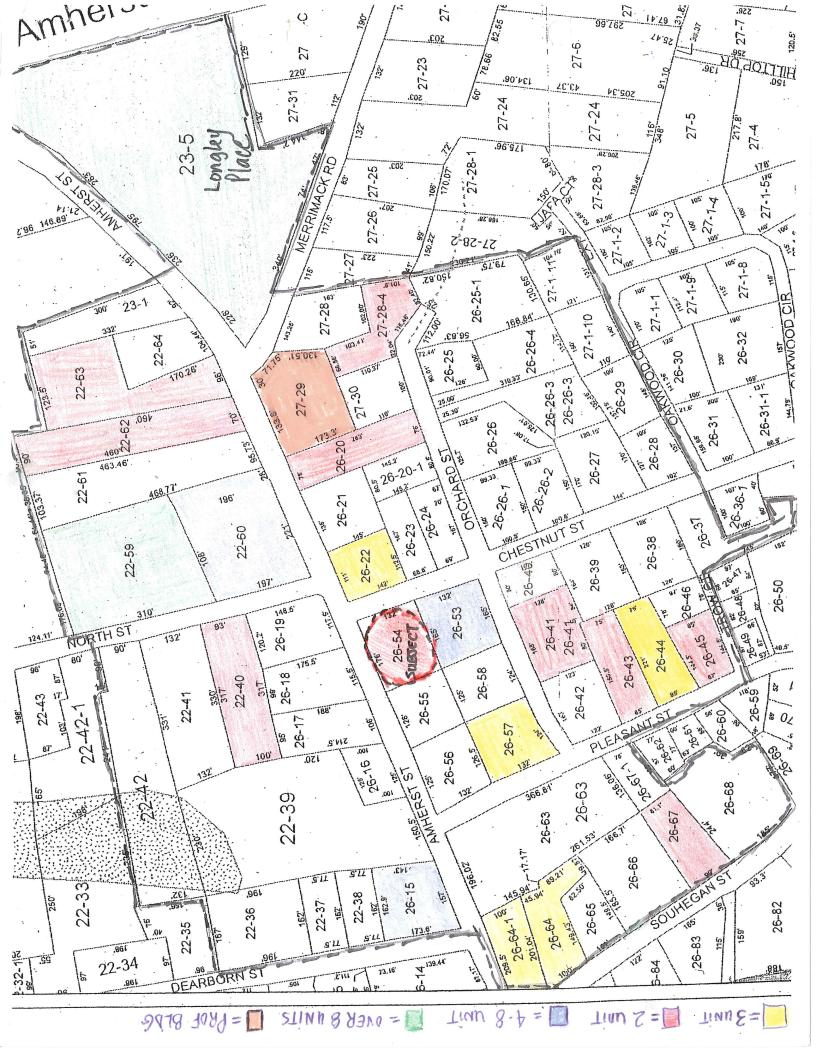
x



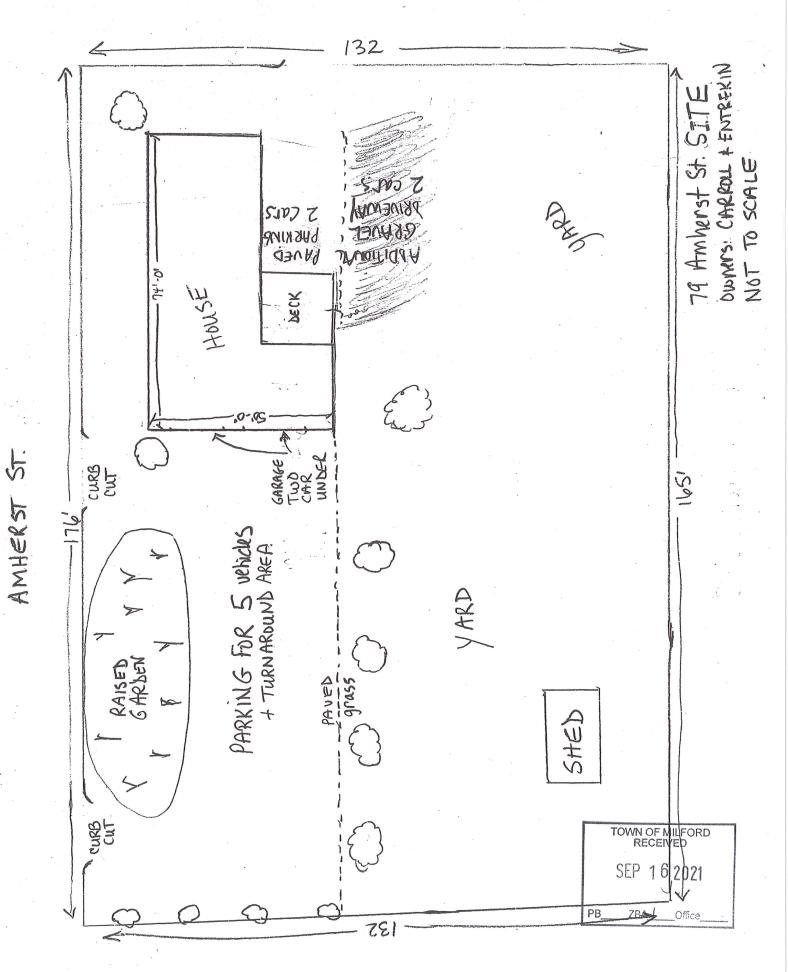
Scale: 1/4" = 1'-0"

Bryan Entrekin Carroll & Deborah **Owners:**

the second



CHESTNUT ST.





Google Maps 79 Amherst St



Town Hall 1 Union Square Milford, NH 03055-4240 (603) 673-7964 Fax (603) 673-2273 www.milford.nh.gov

TDD Access: Relay NH 1-800-735-2964

Town of wilford

ZONING BOARD OF ADJUSTMENT

NOTICE OF DECISION

You are hereby notified that the request of Deborah Carroll and Bryan Entrekin, owners of 79 Amherst Street, Map 26, Lot 54, Residence "A" district, for a variance from Article V, Section 5.02.1 to permit a two (2) family dwelling, was approved by a 4-1 vote effective June 18, 2009.

In accordance with NH RSA 677:2, application for a rehearing in this matter must be received by the Board of Adjustment prior to close of business (4:30 p.m.) on July 17, 2009.

In addition, in accordance with the Town of Milford Zoning Ordinance, Article X, Section 10.060 – Expiration, the special exception shall become null and void within one (1) year if work covered by the special exception has not been executed or if an extension has not been applied for.

Case # 21-09

Dated: June 18, 2009

Len Harten, Acting Chairman

CC: Dana MacAllister, Residential Building Inspector John Griffin, Griffin & Owen, PC