

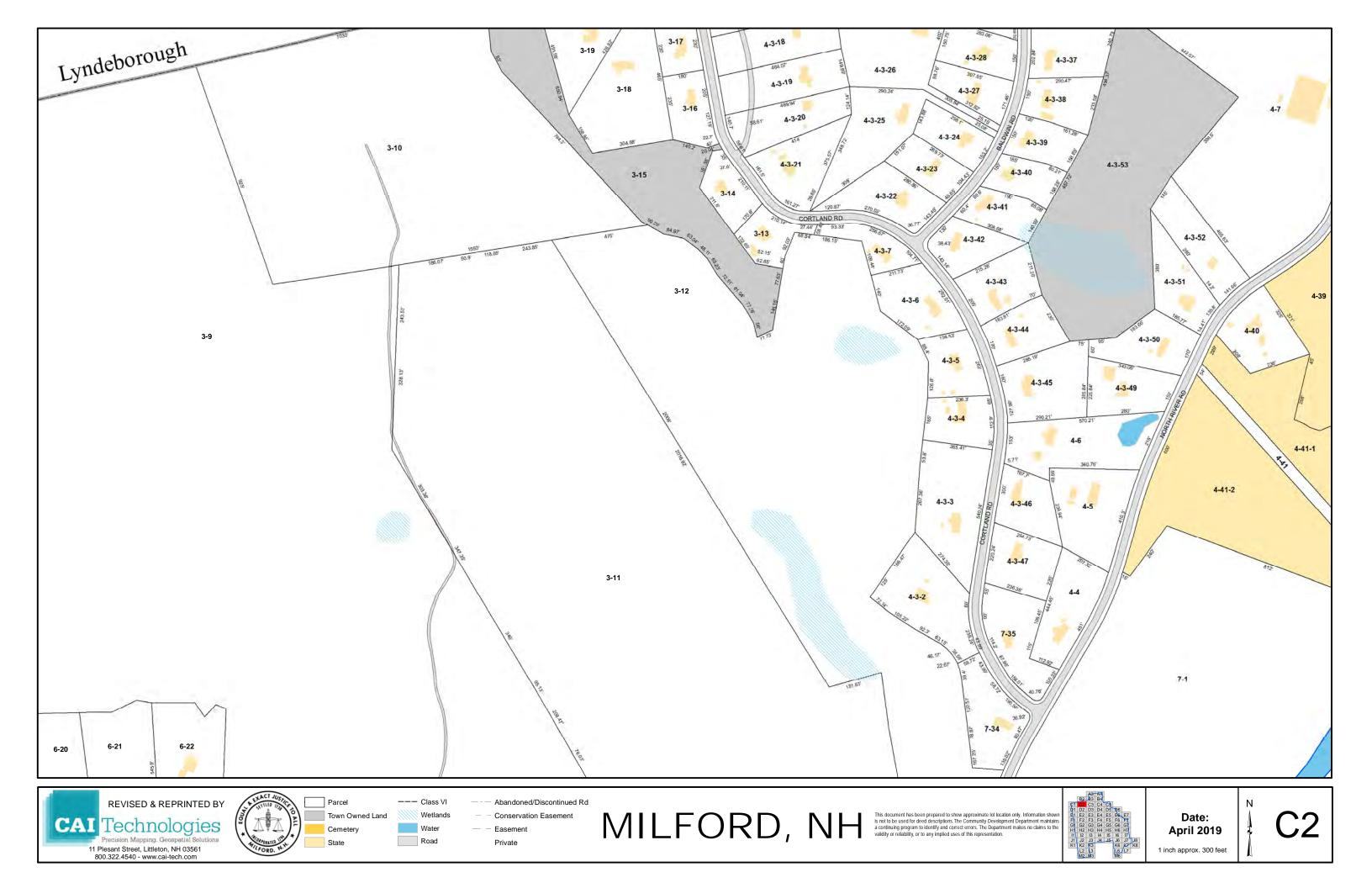


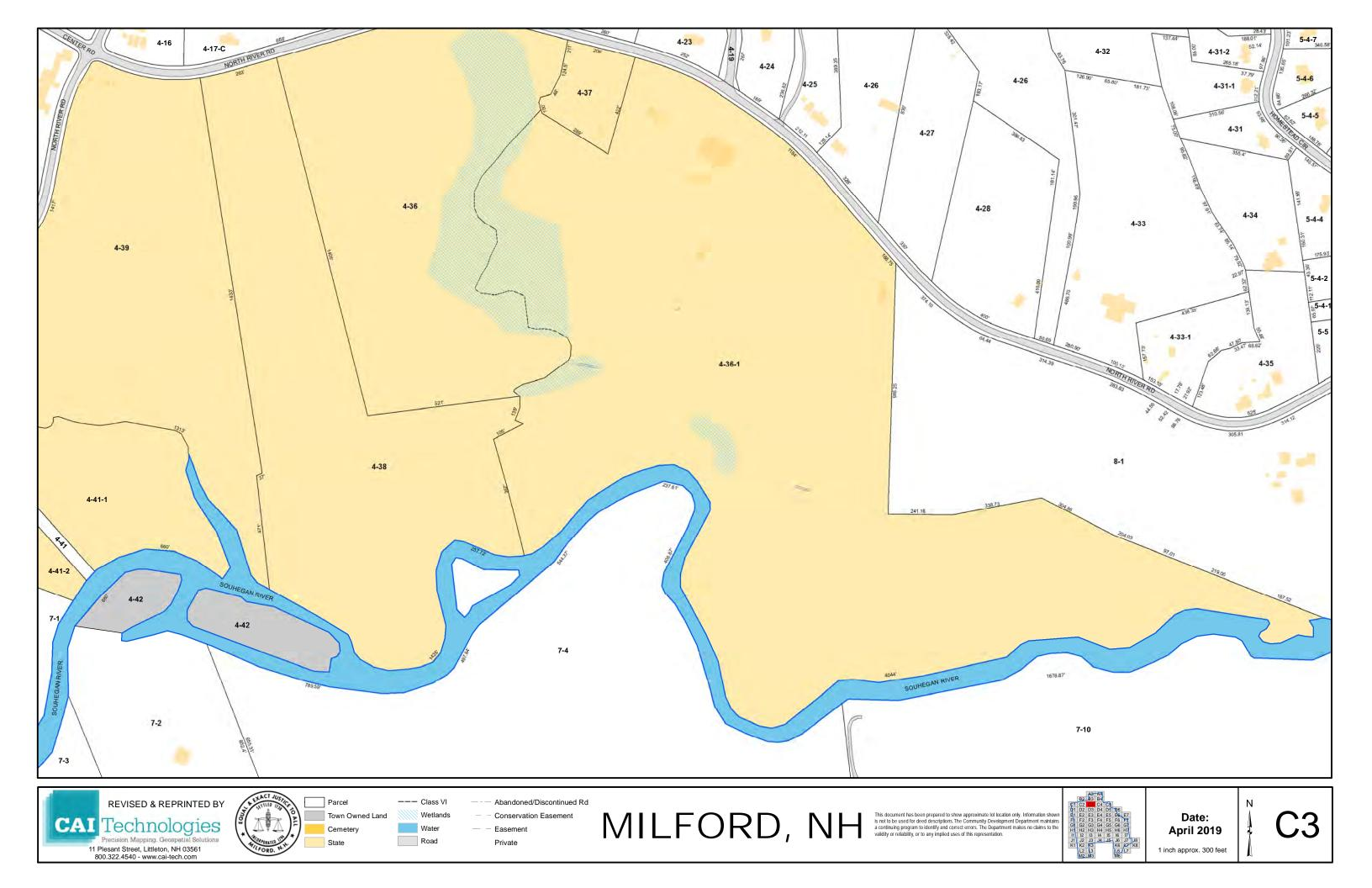


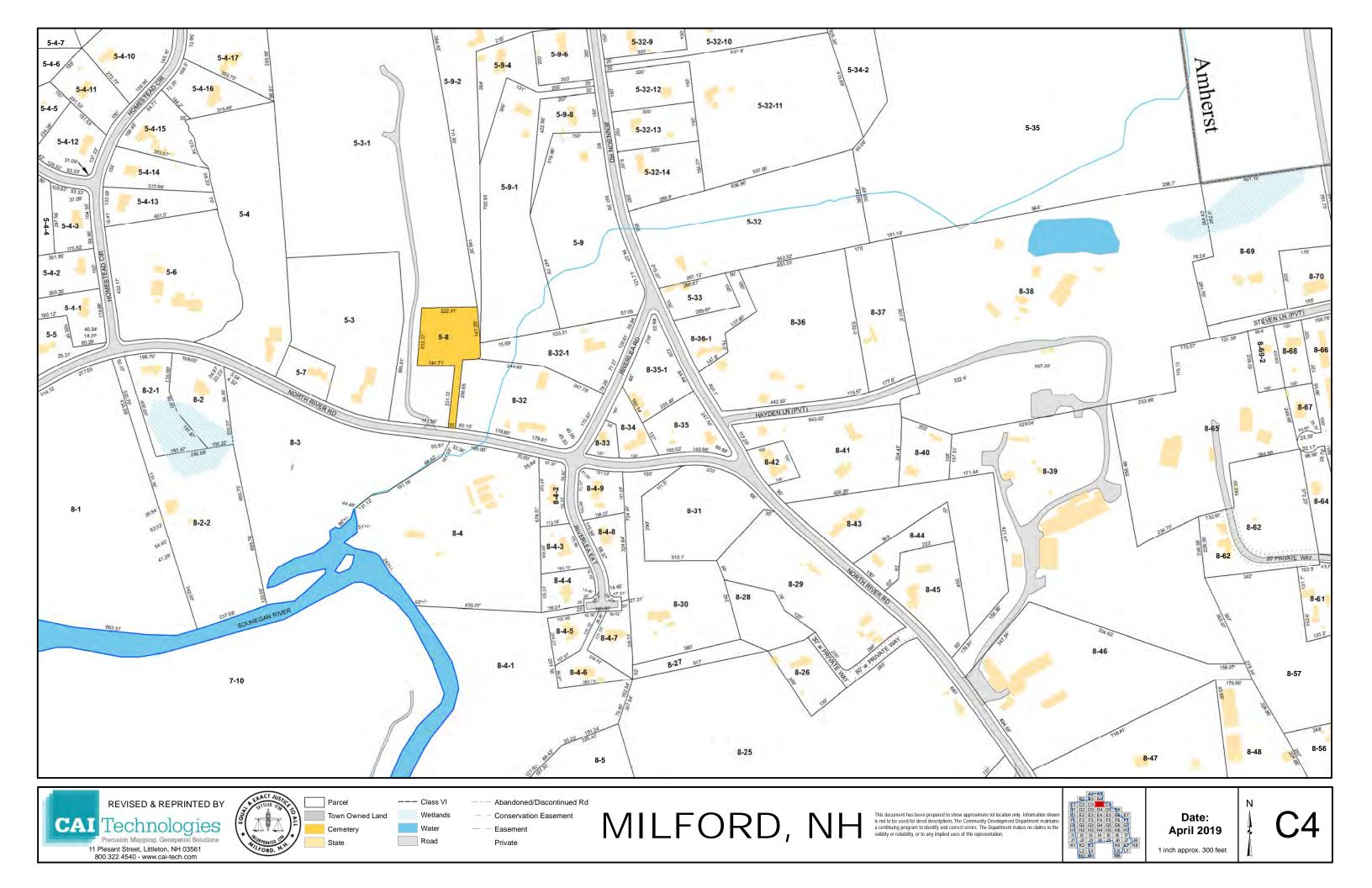


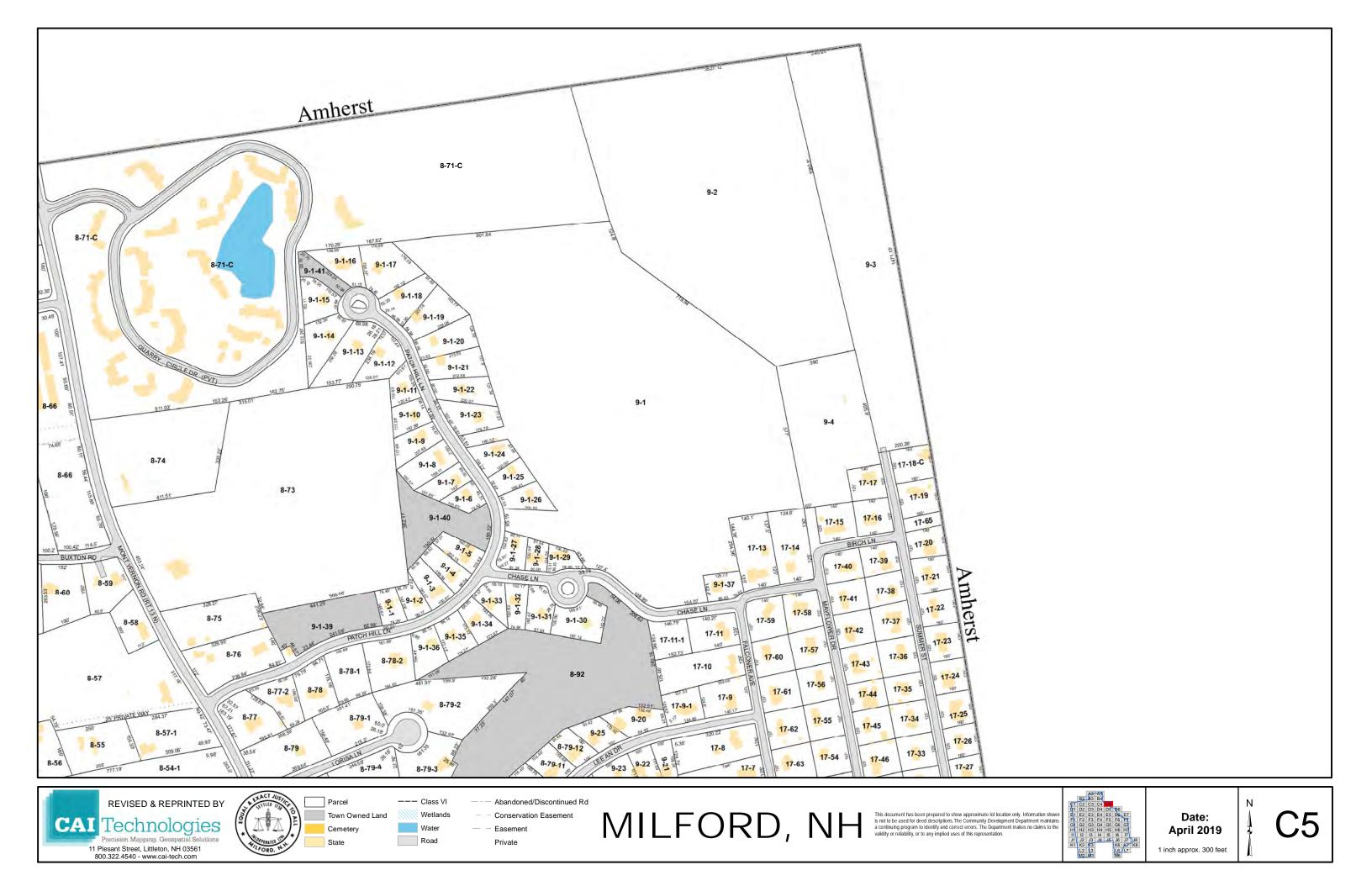
Private

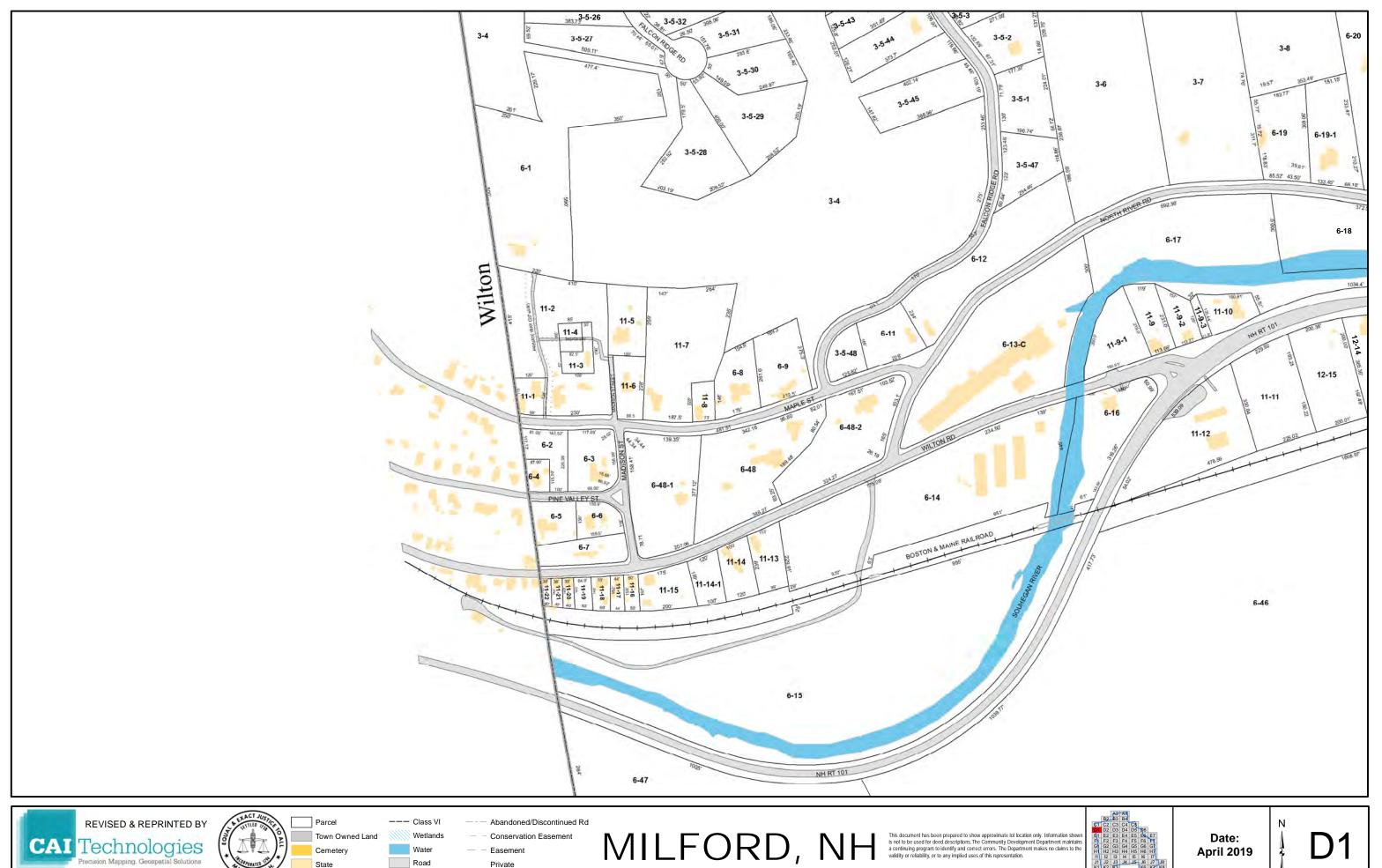

















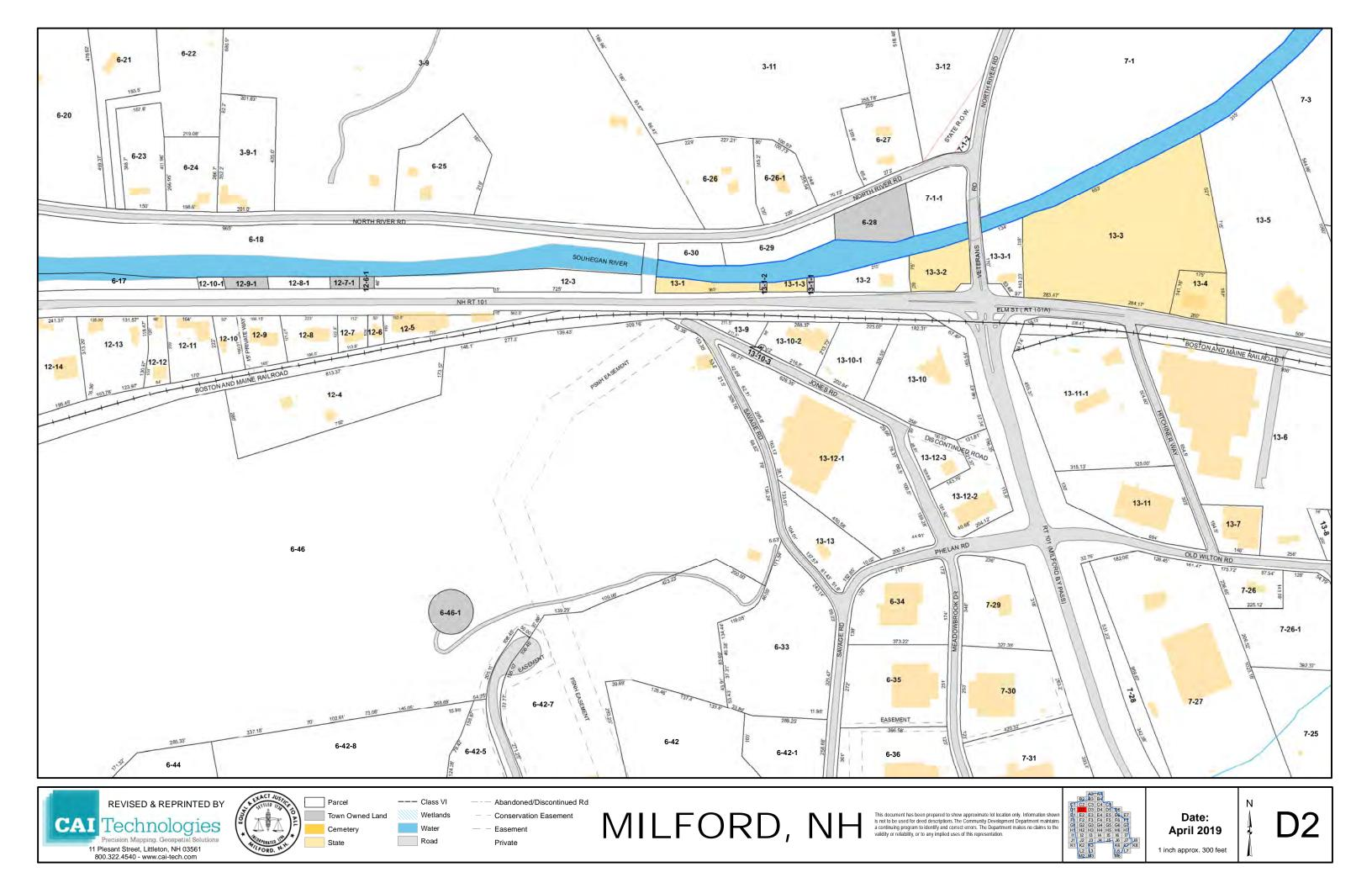


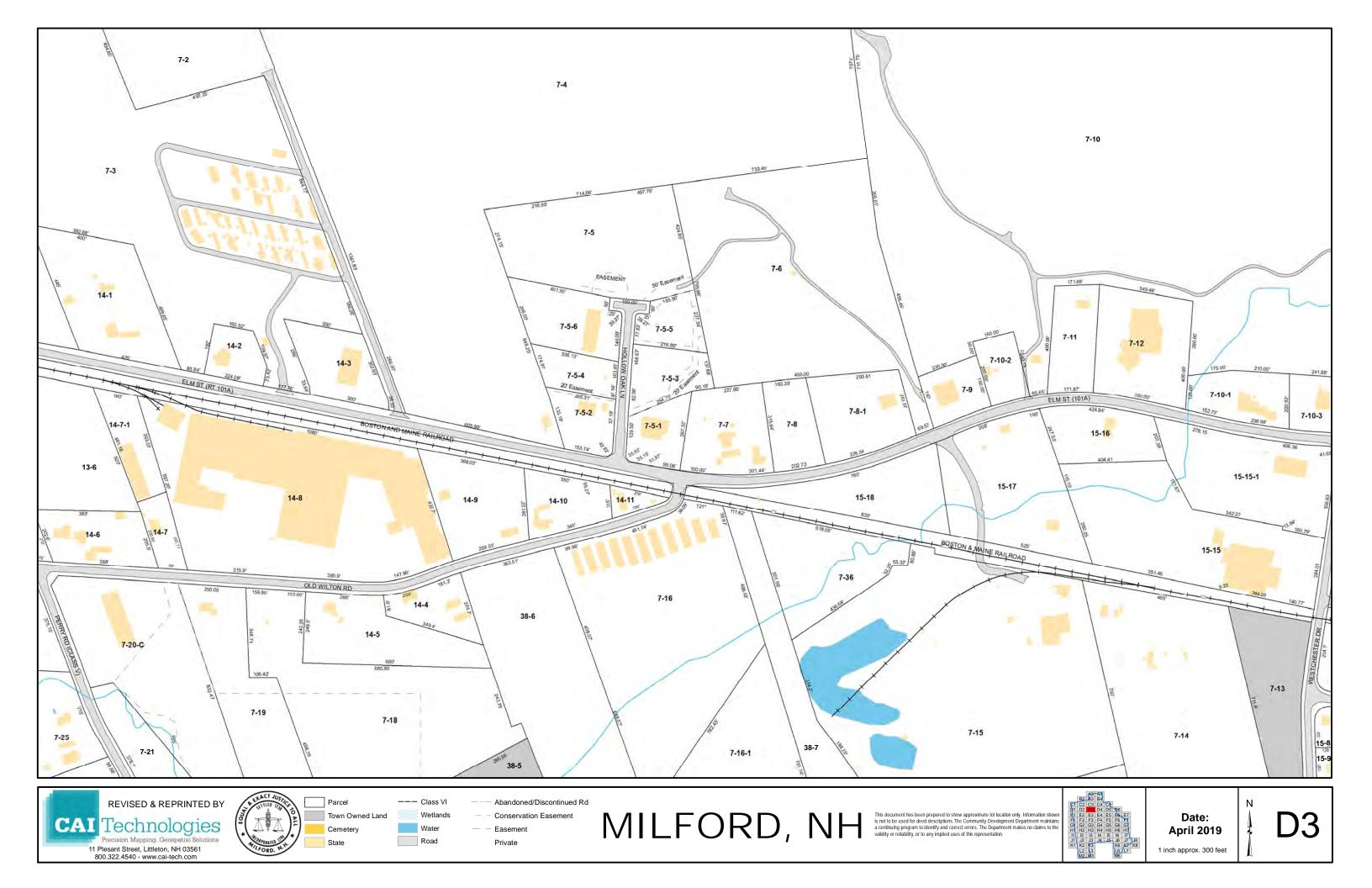
Private

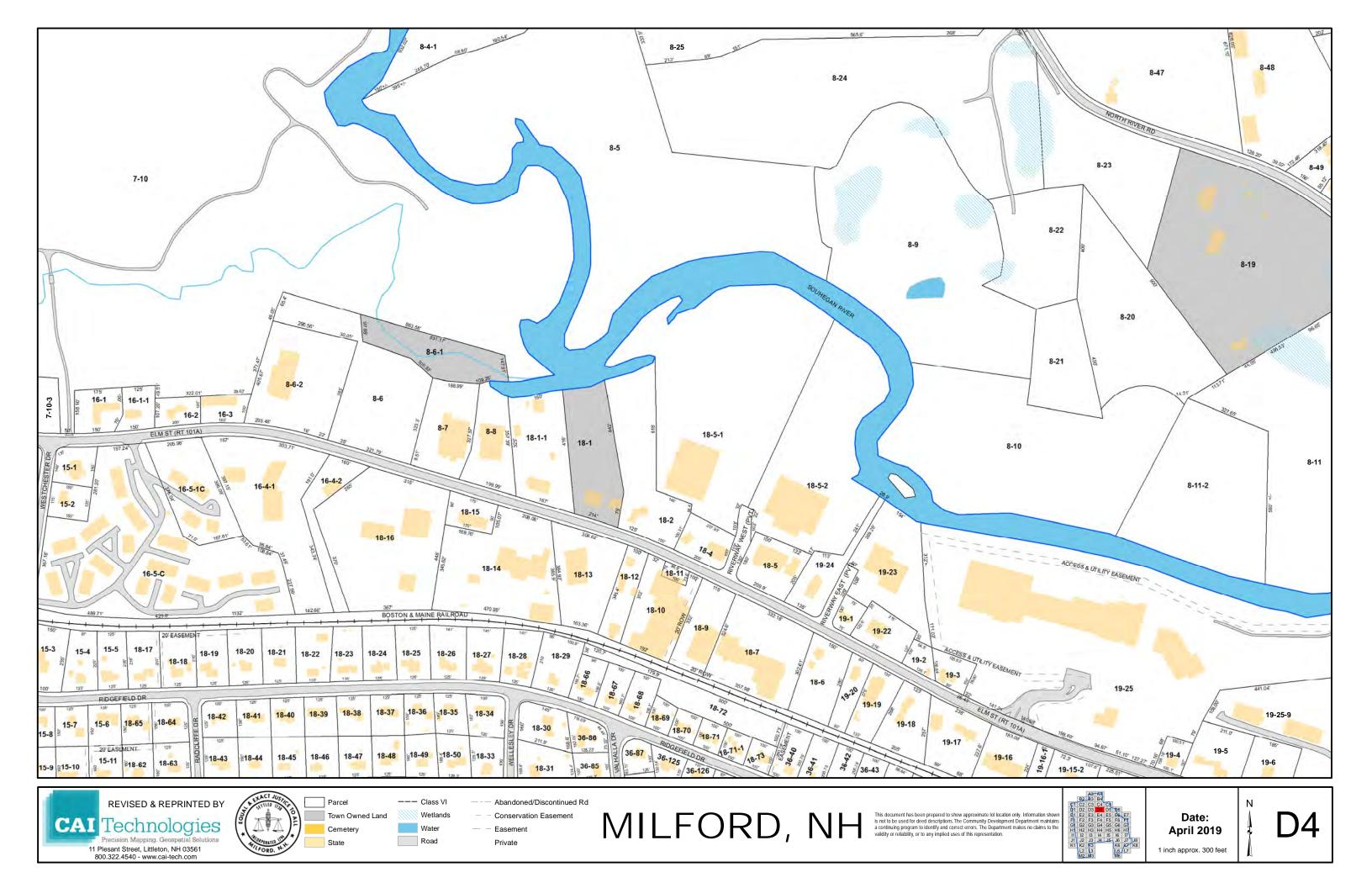


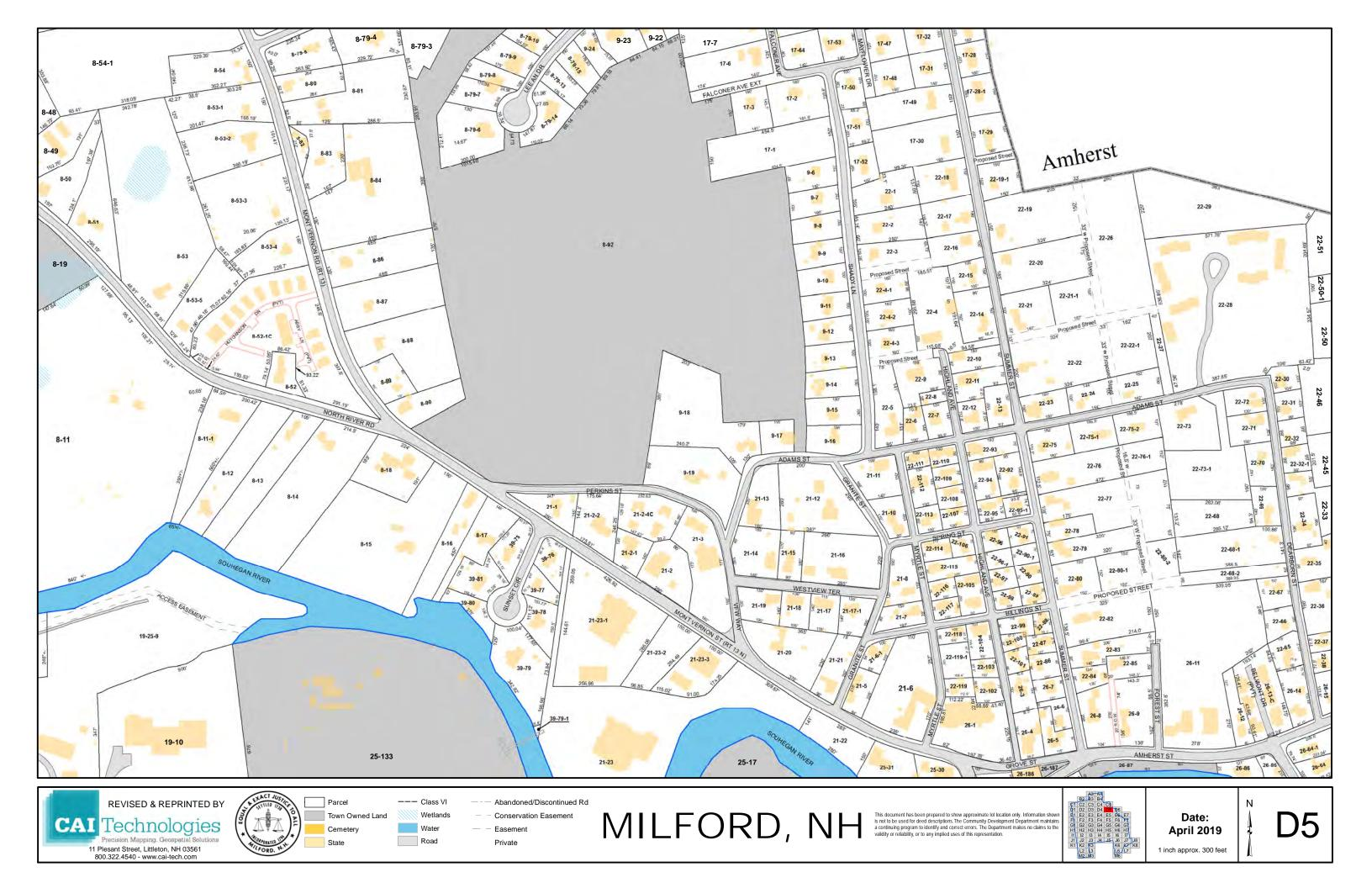


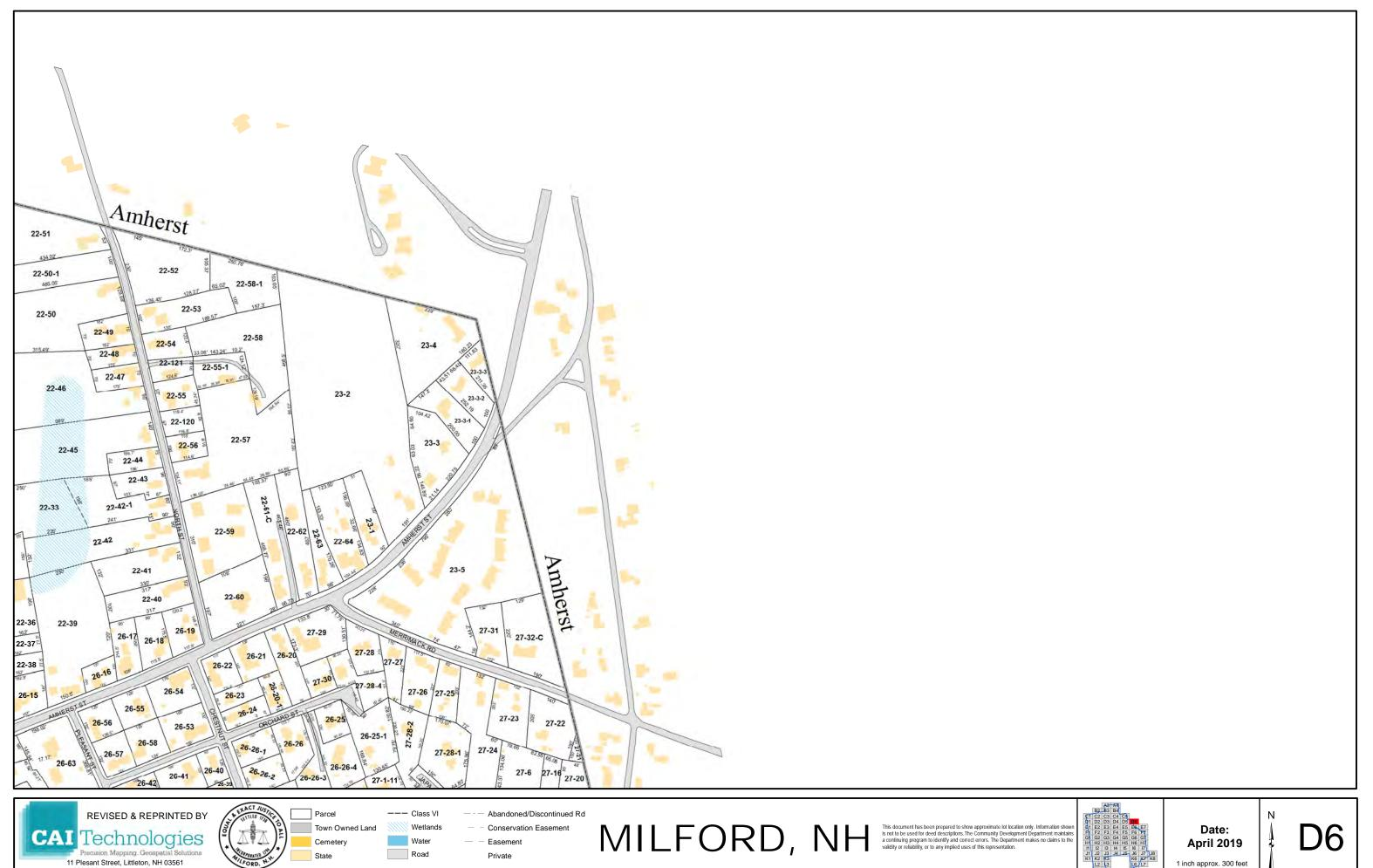
April 2019







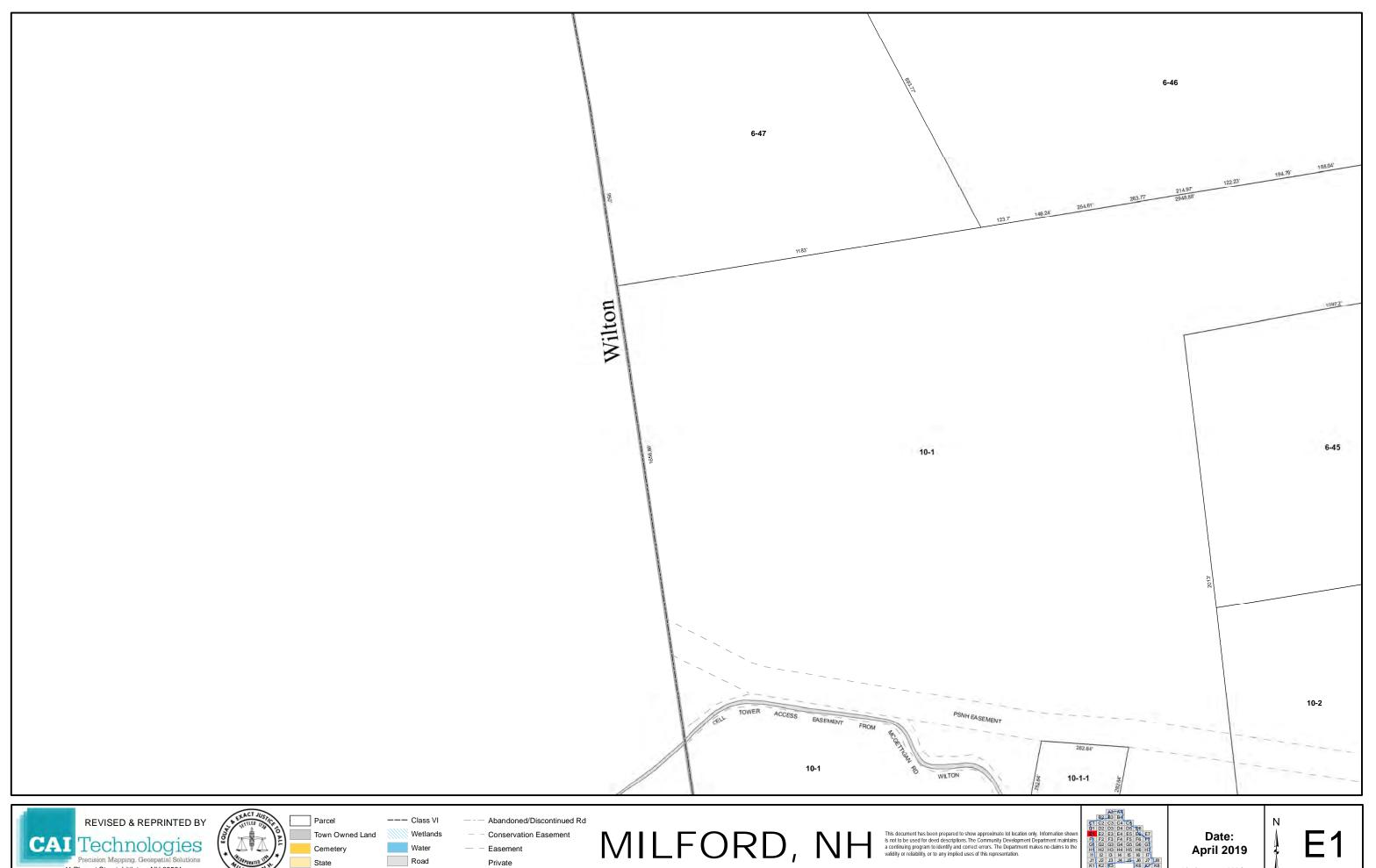











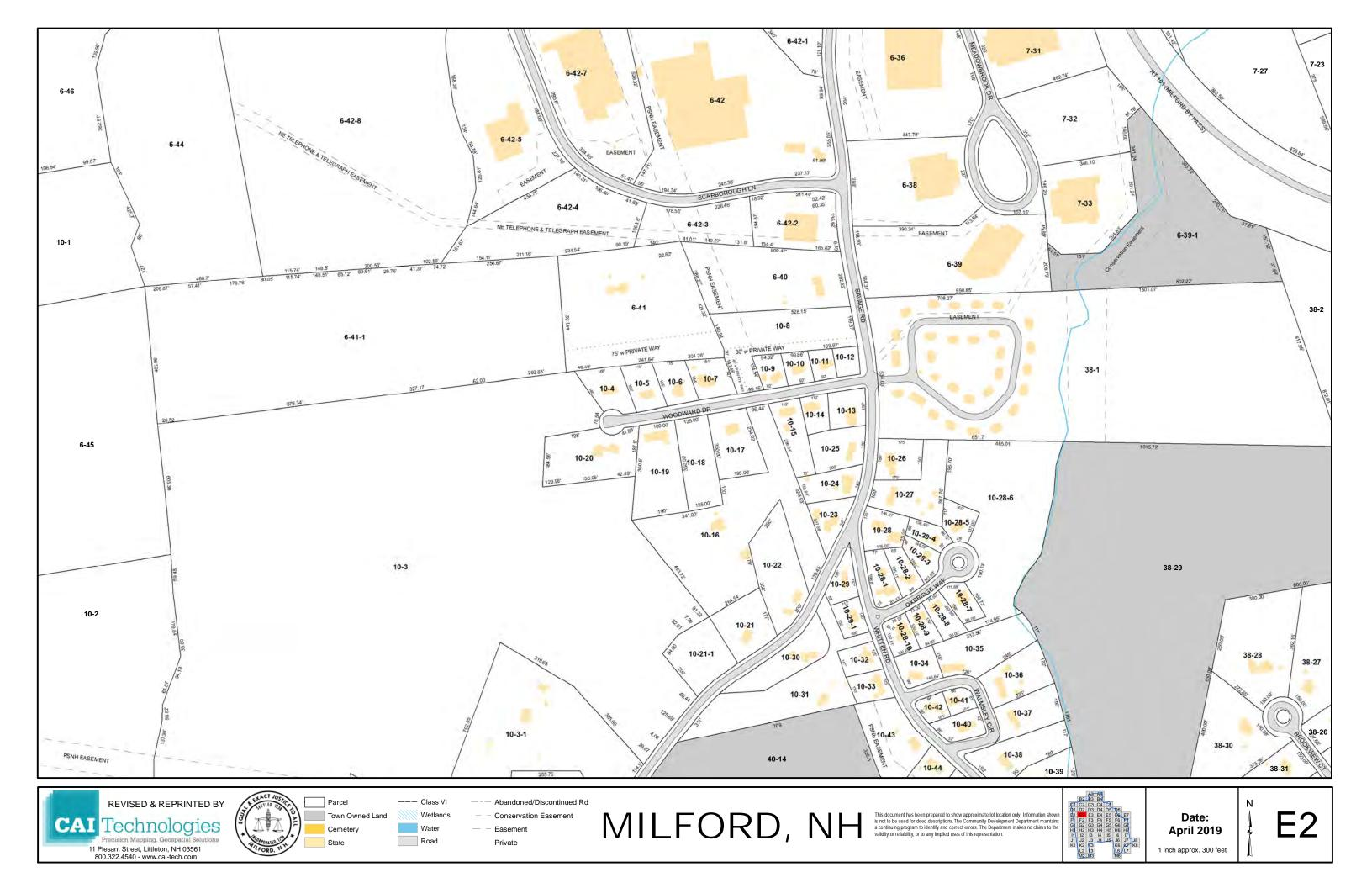


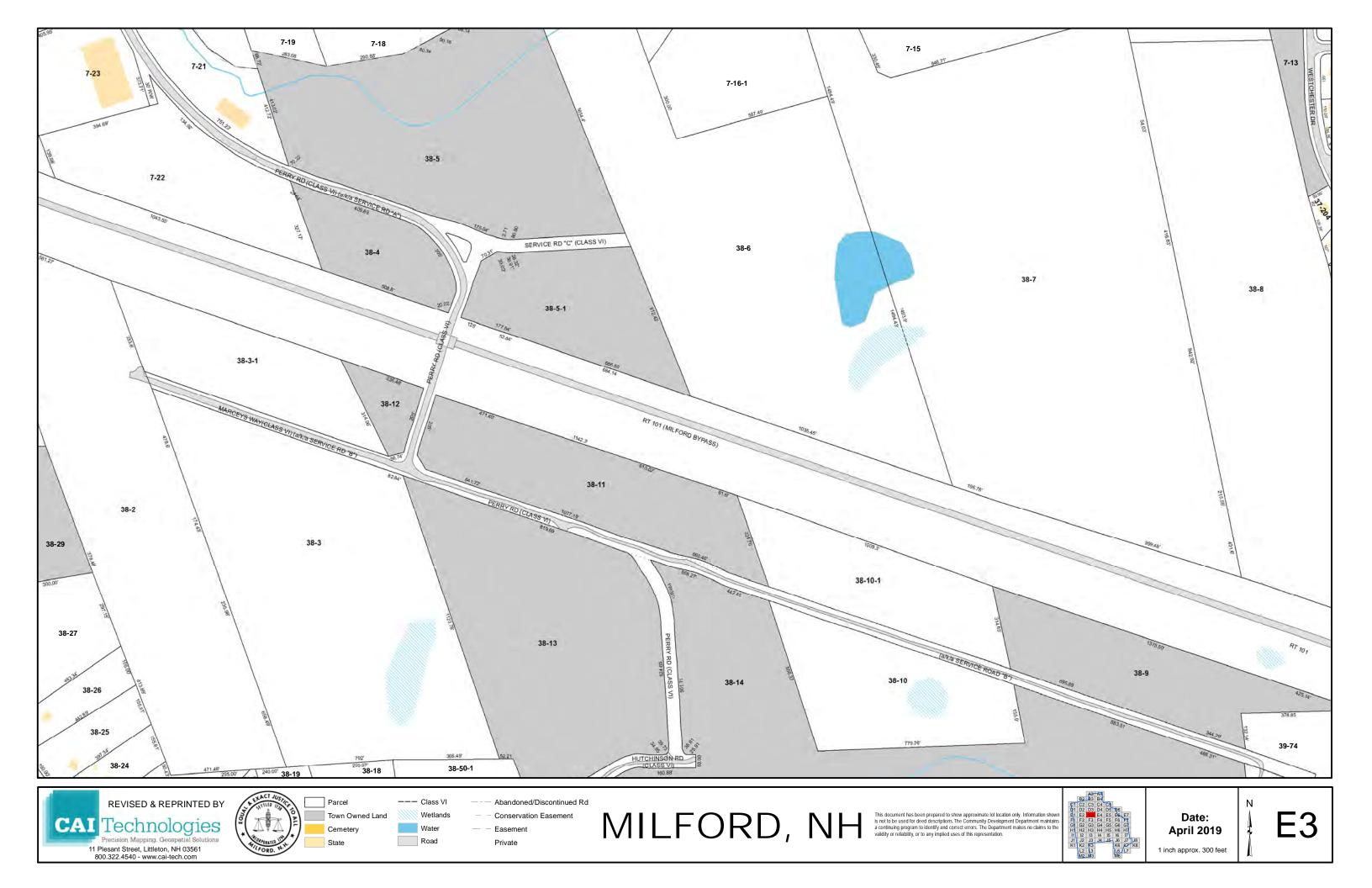


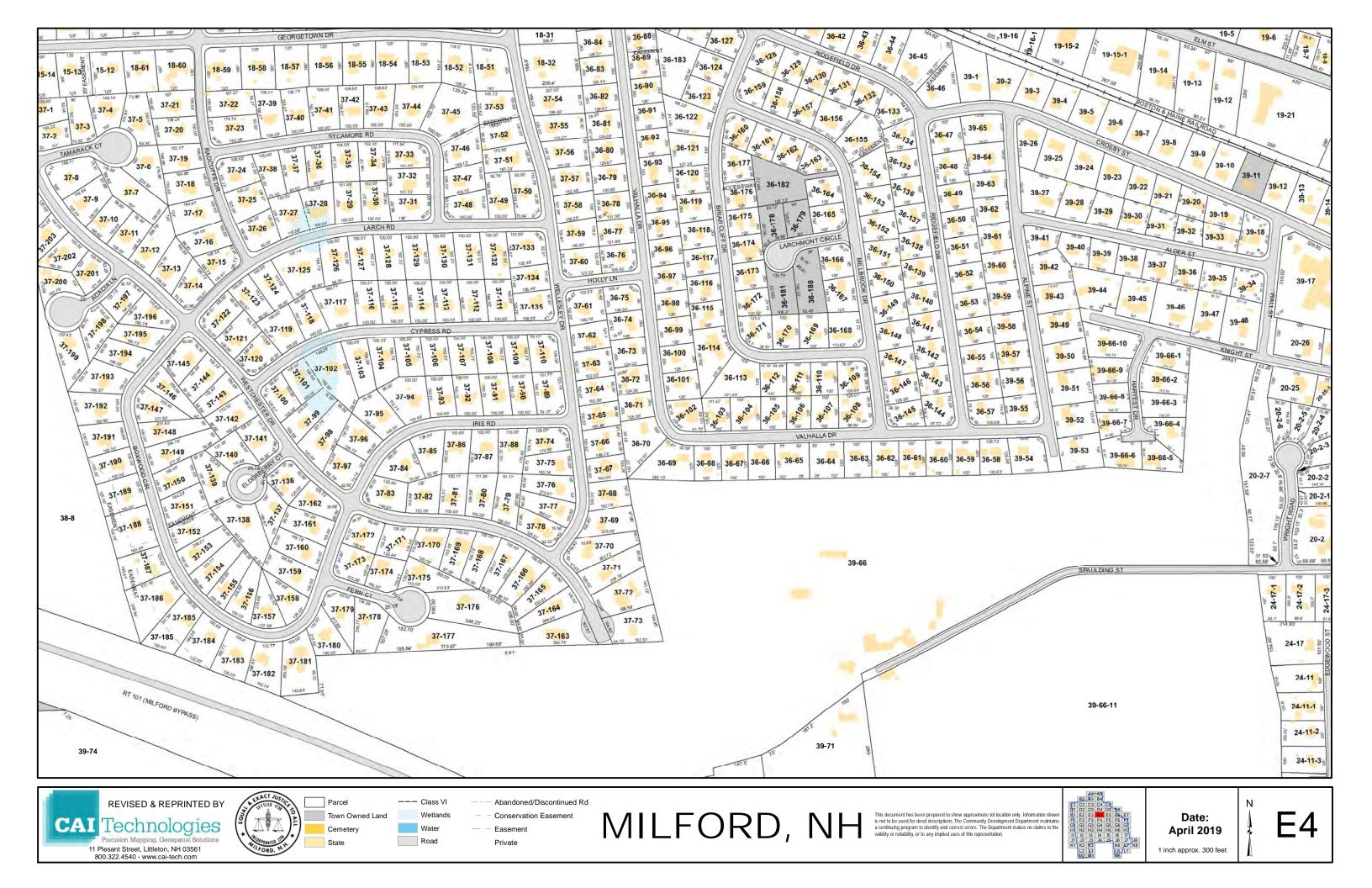


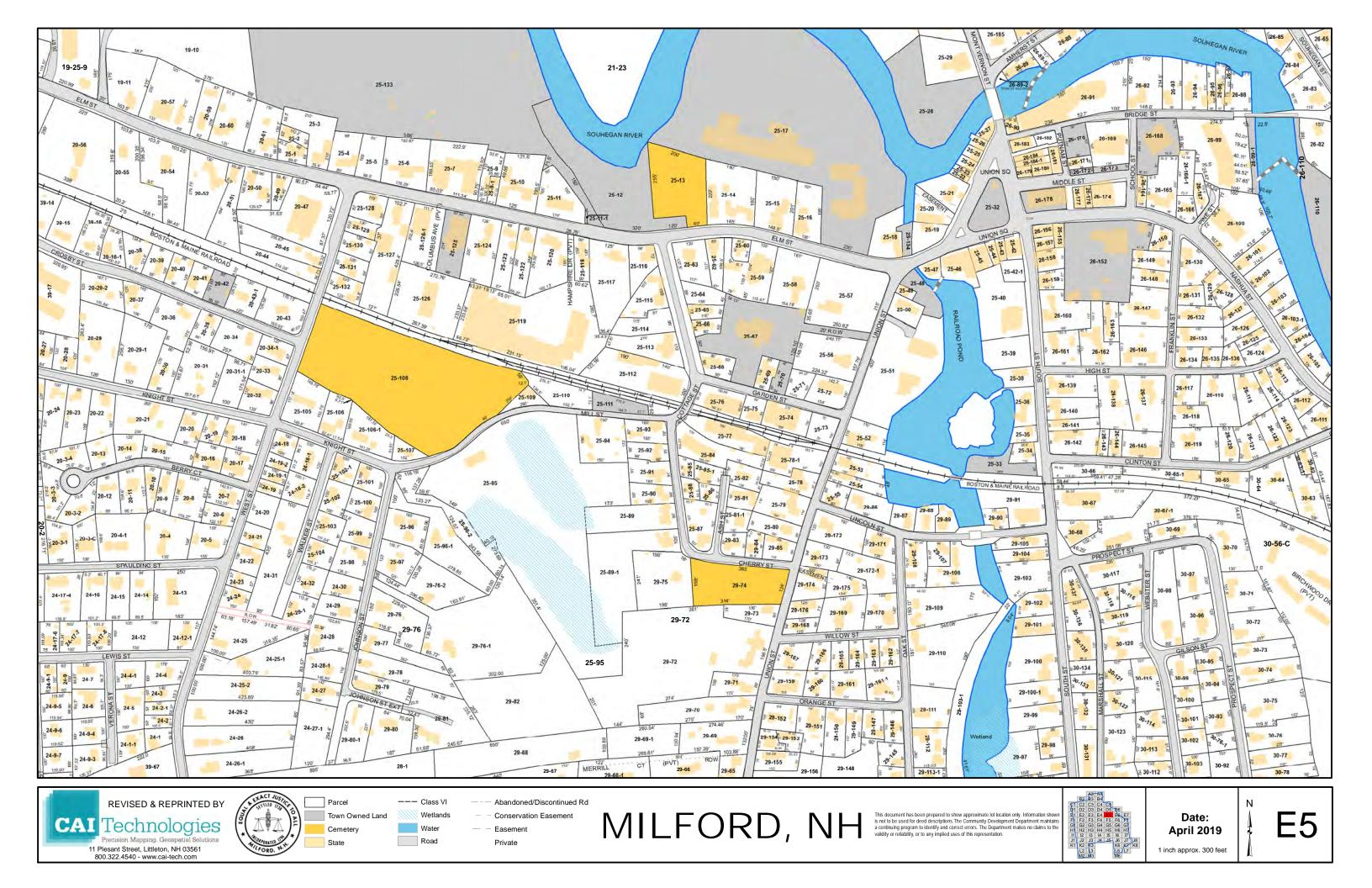


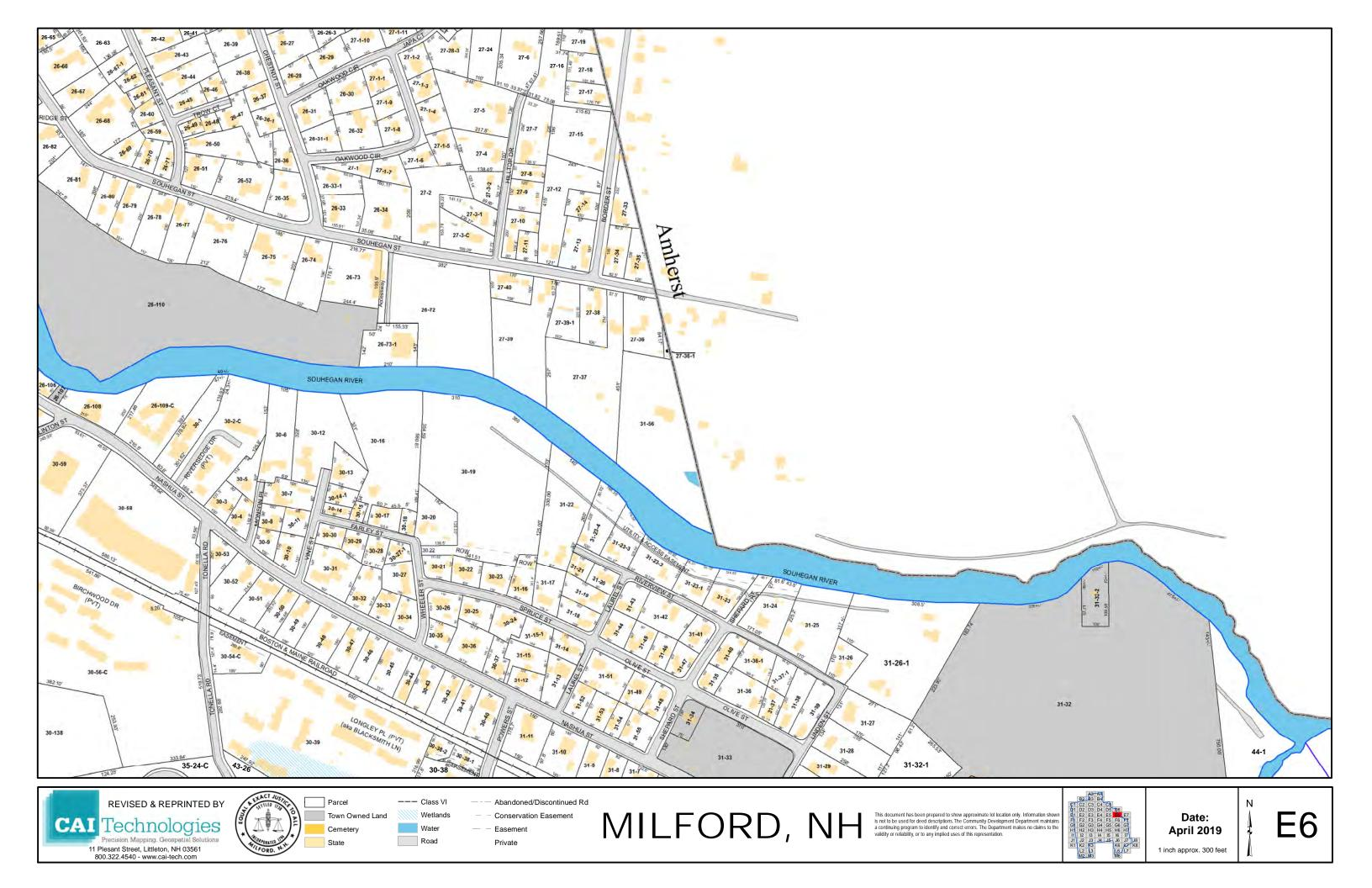


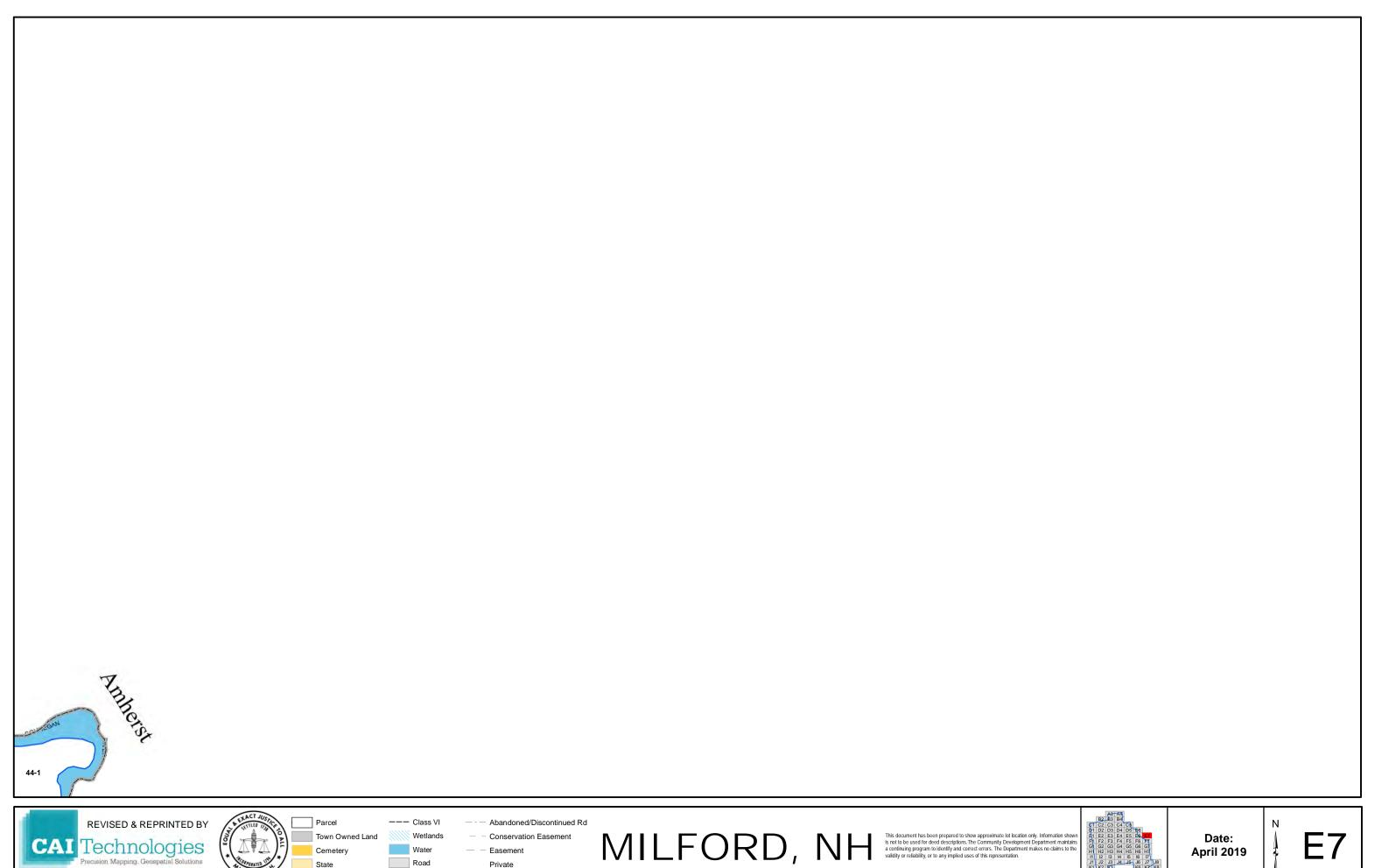










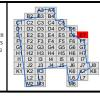






Road

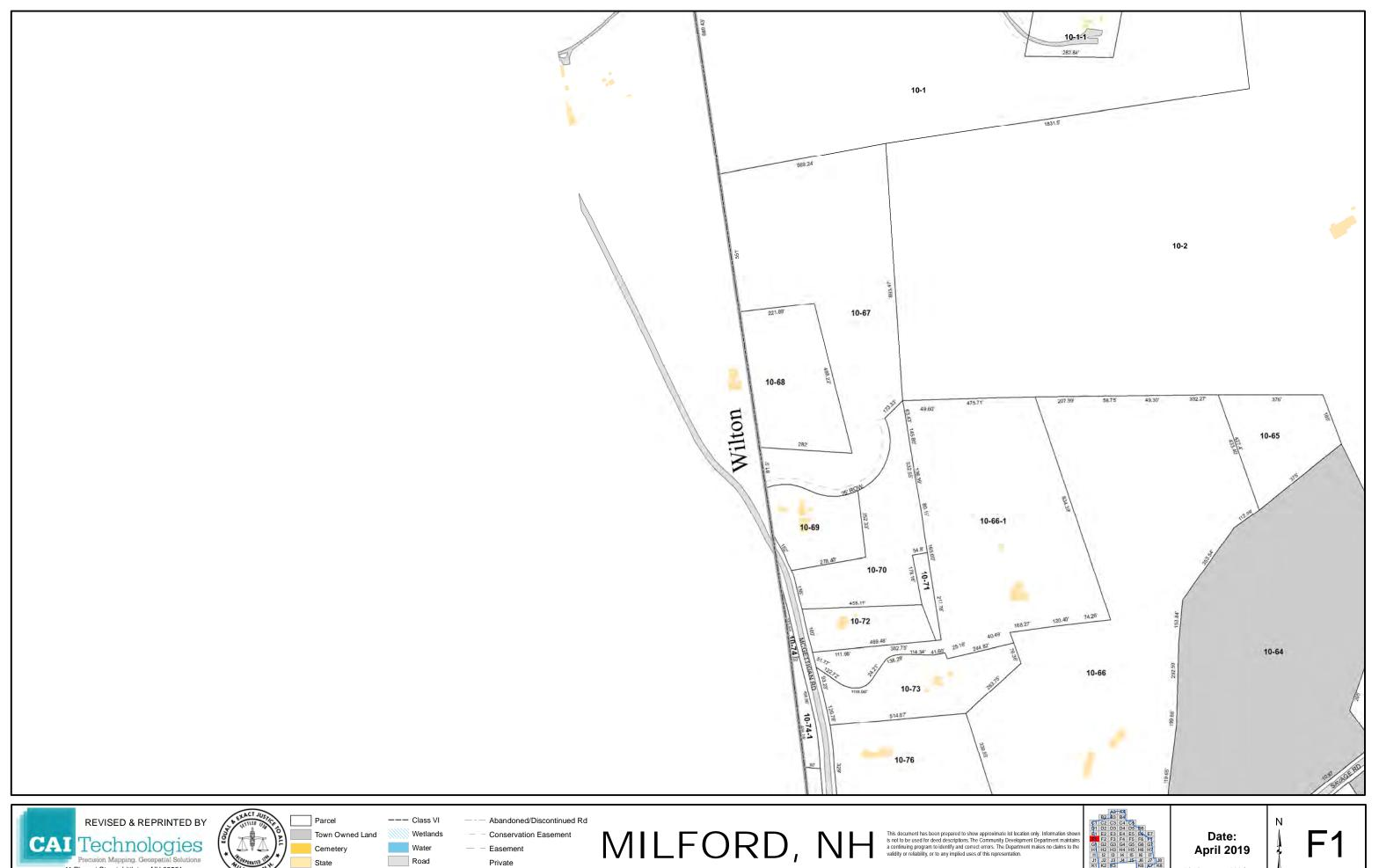
Private




April 2019

1 inch approx. 300 feet

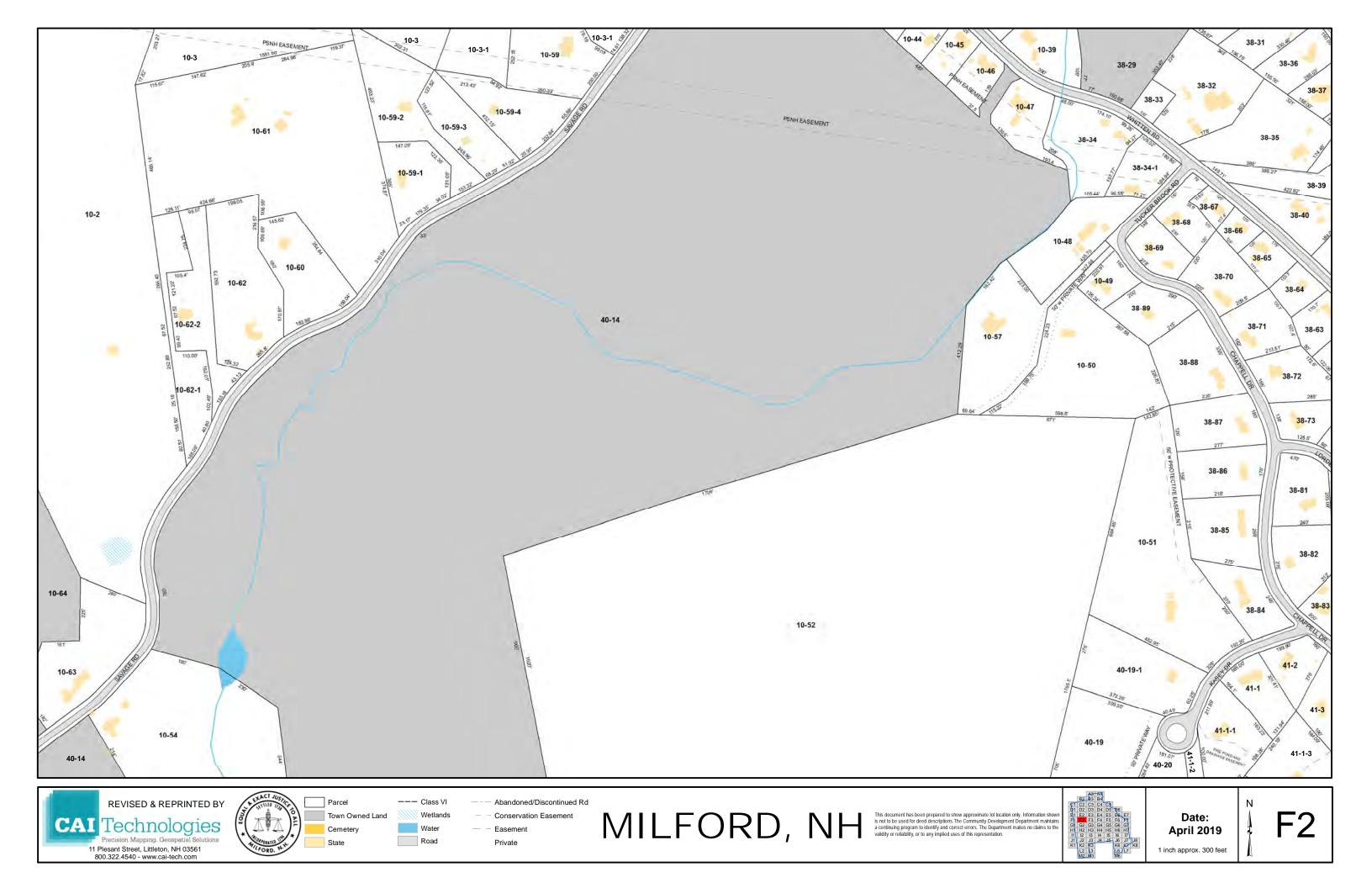
E7

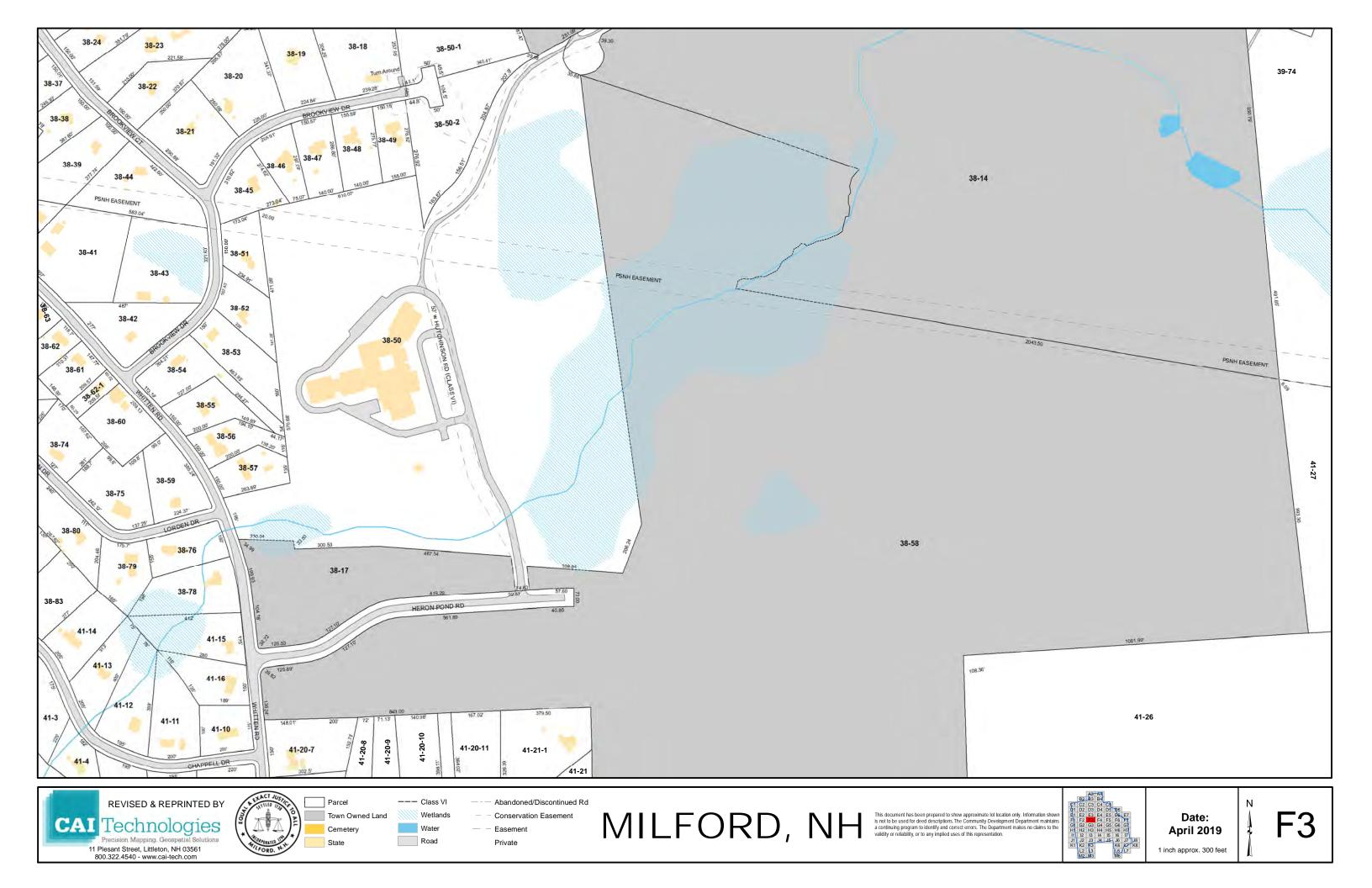


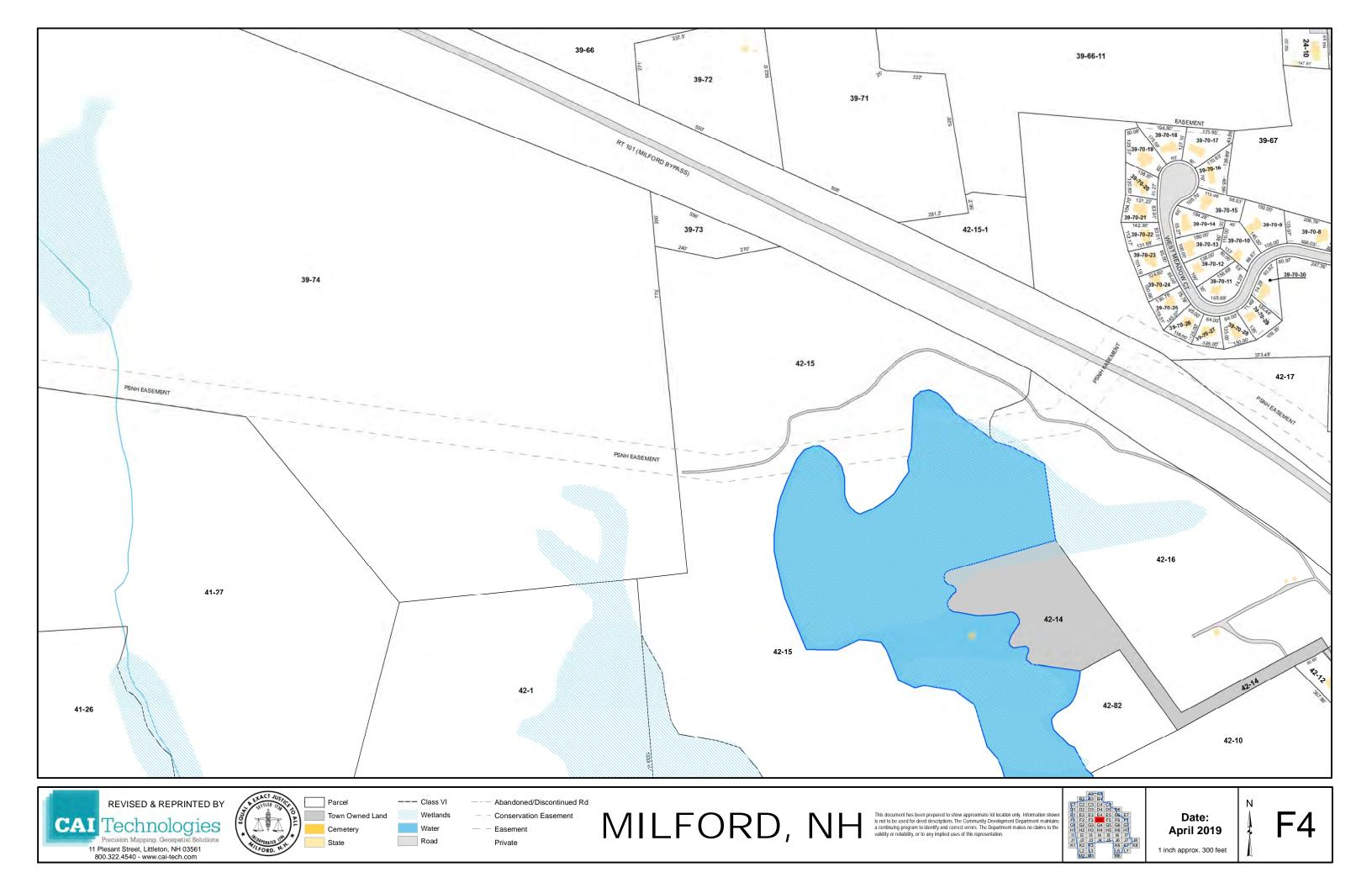


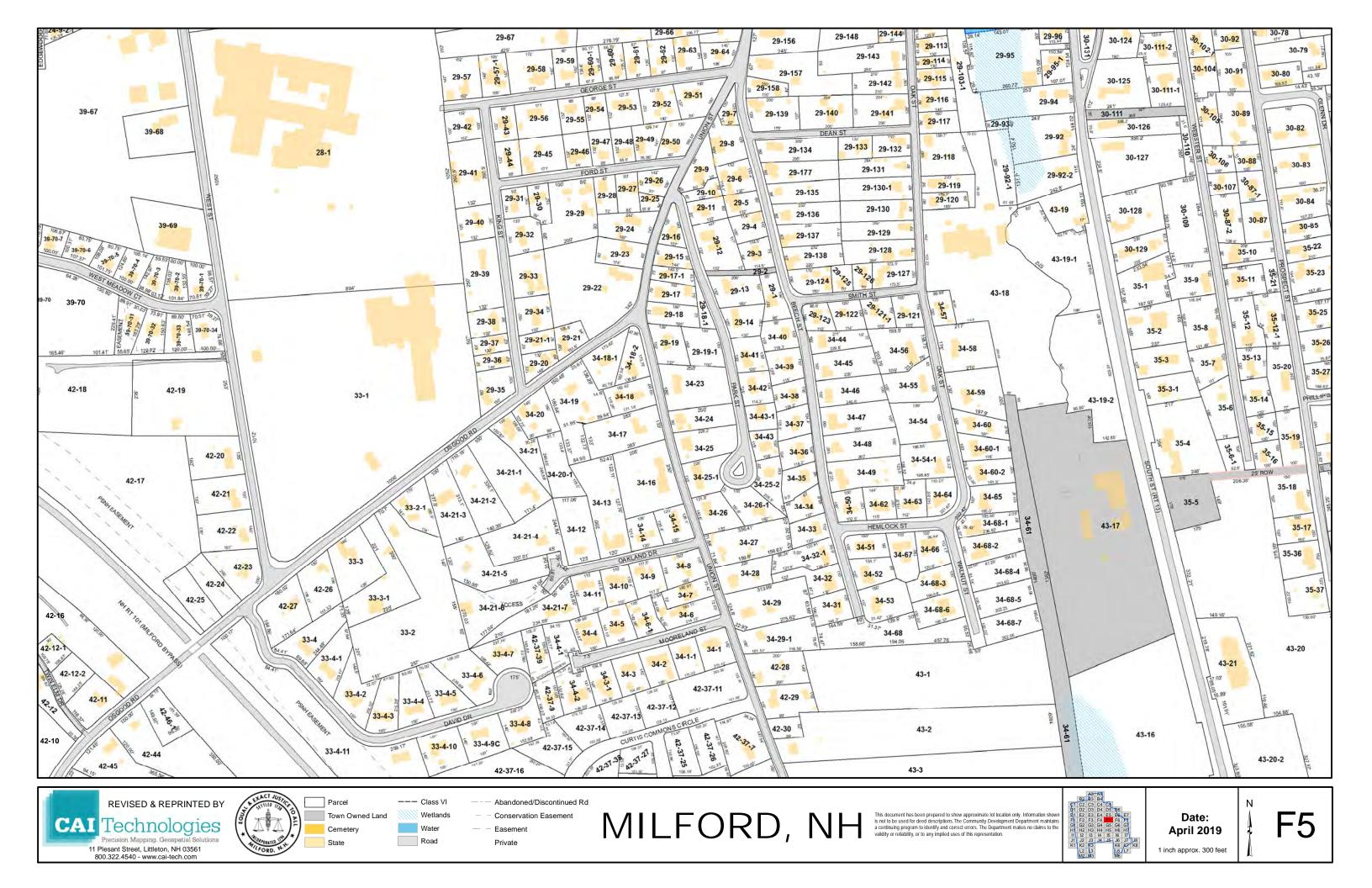


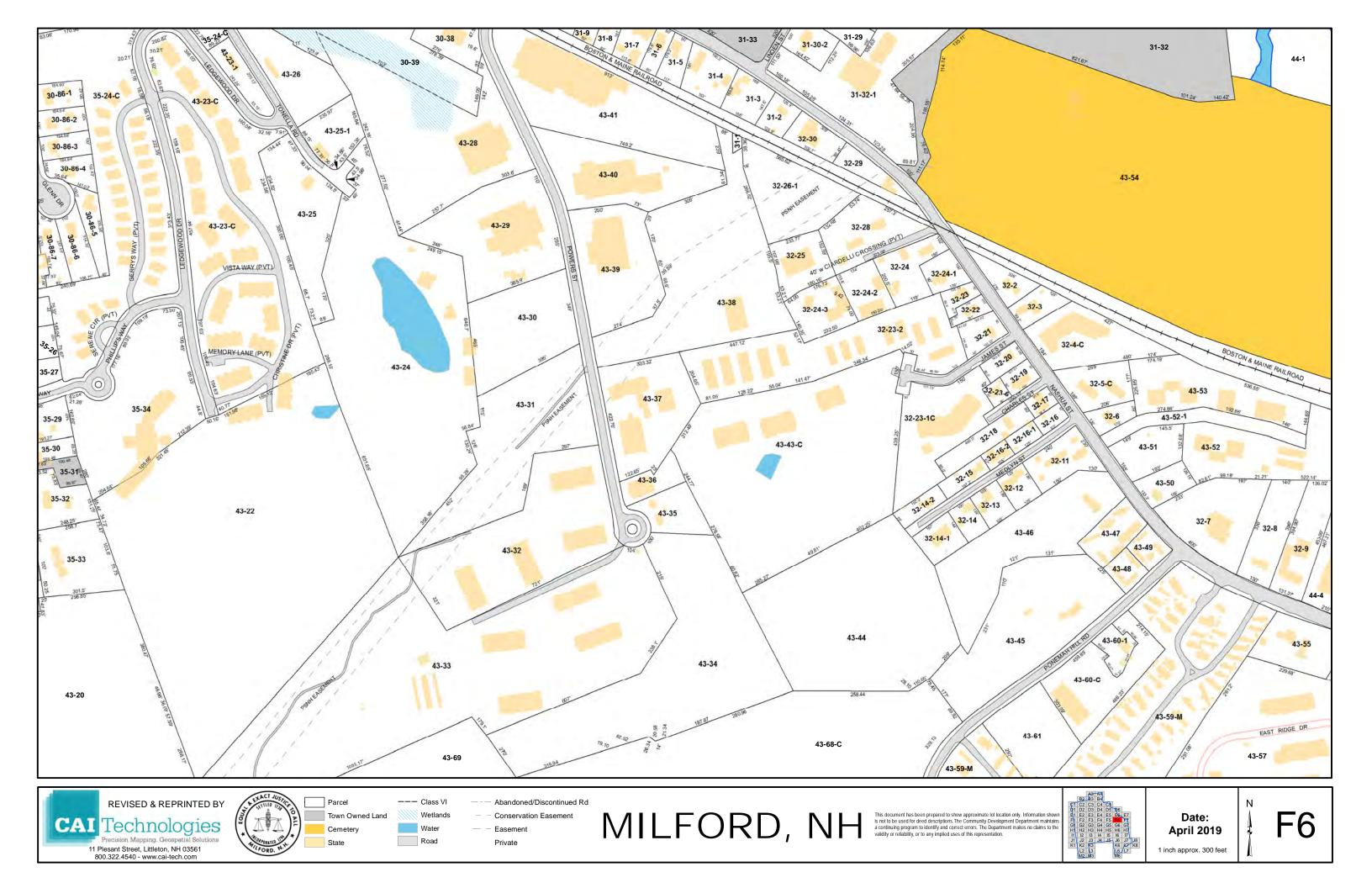


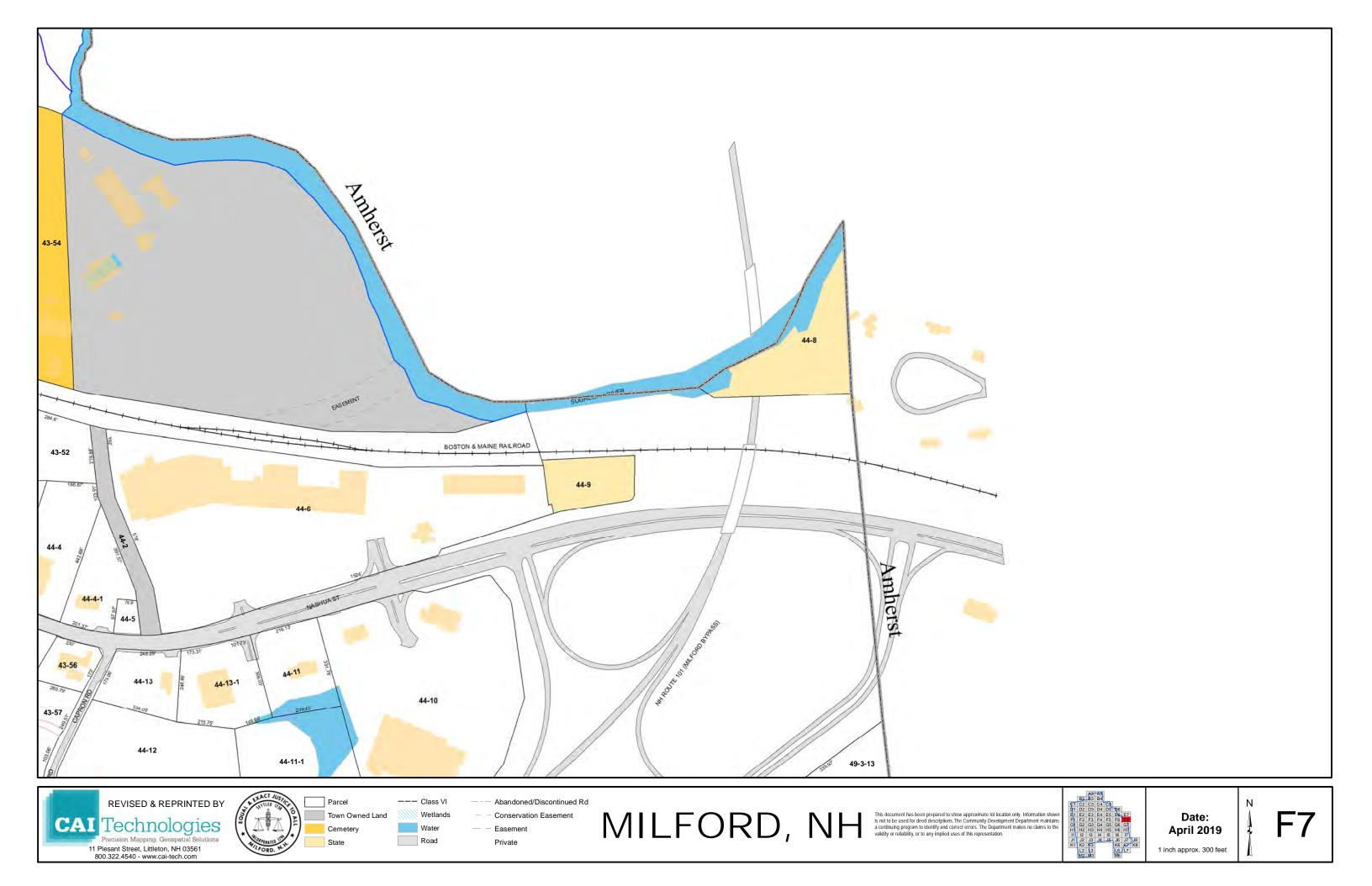


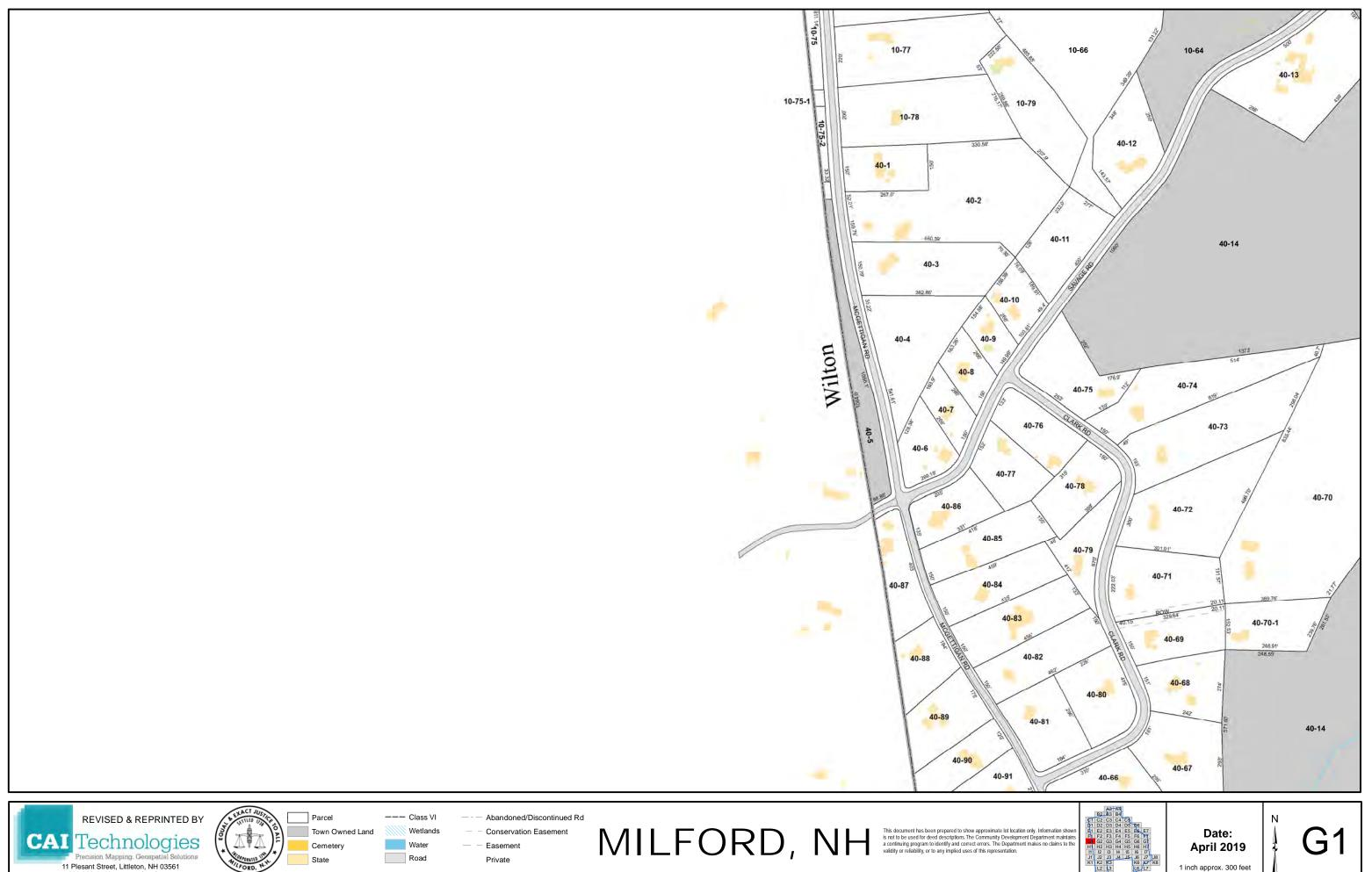









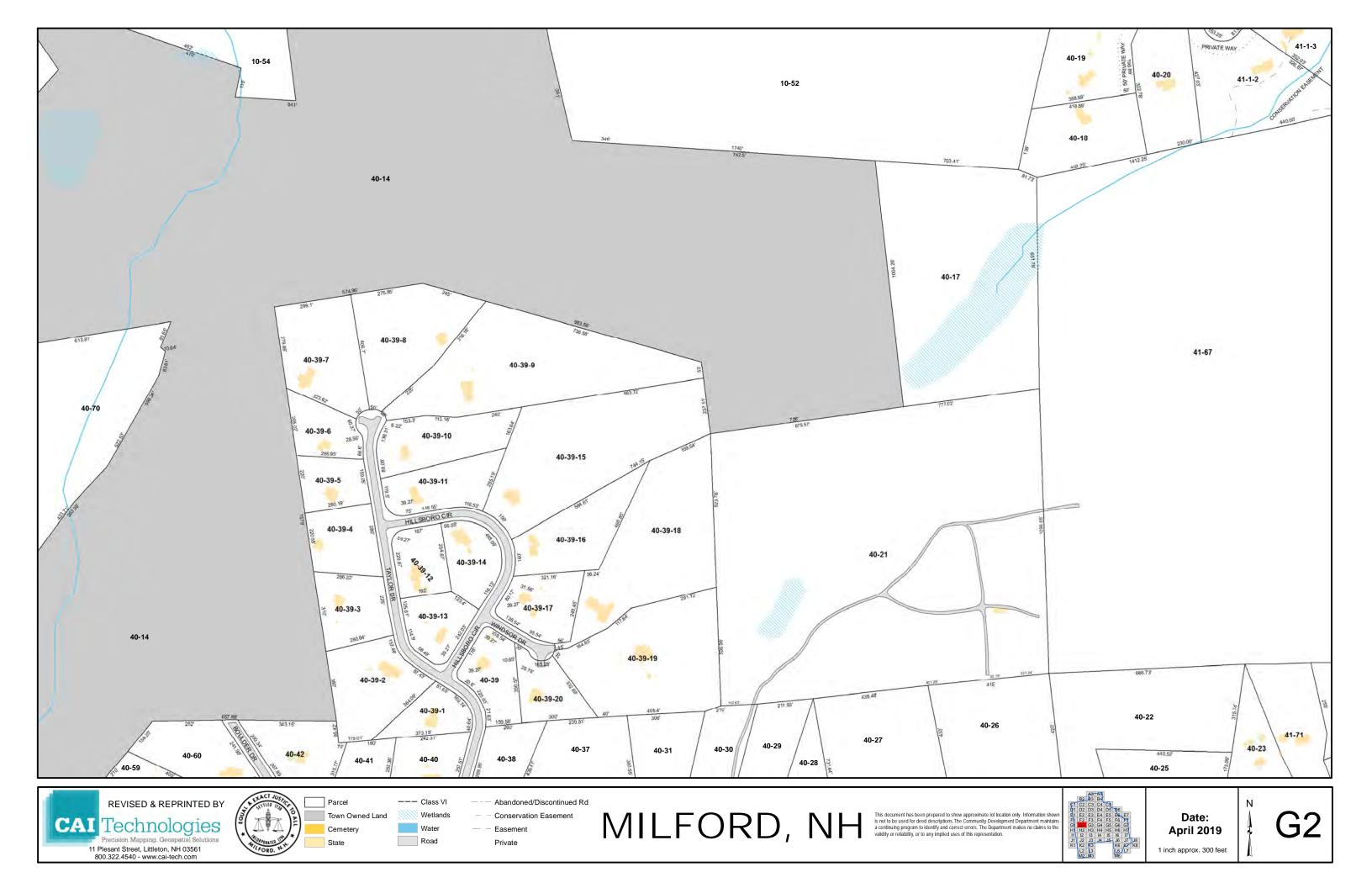


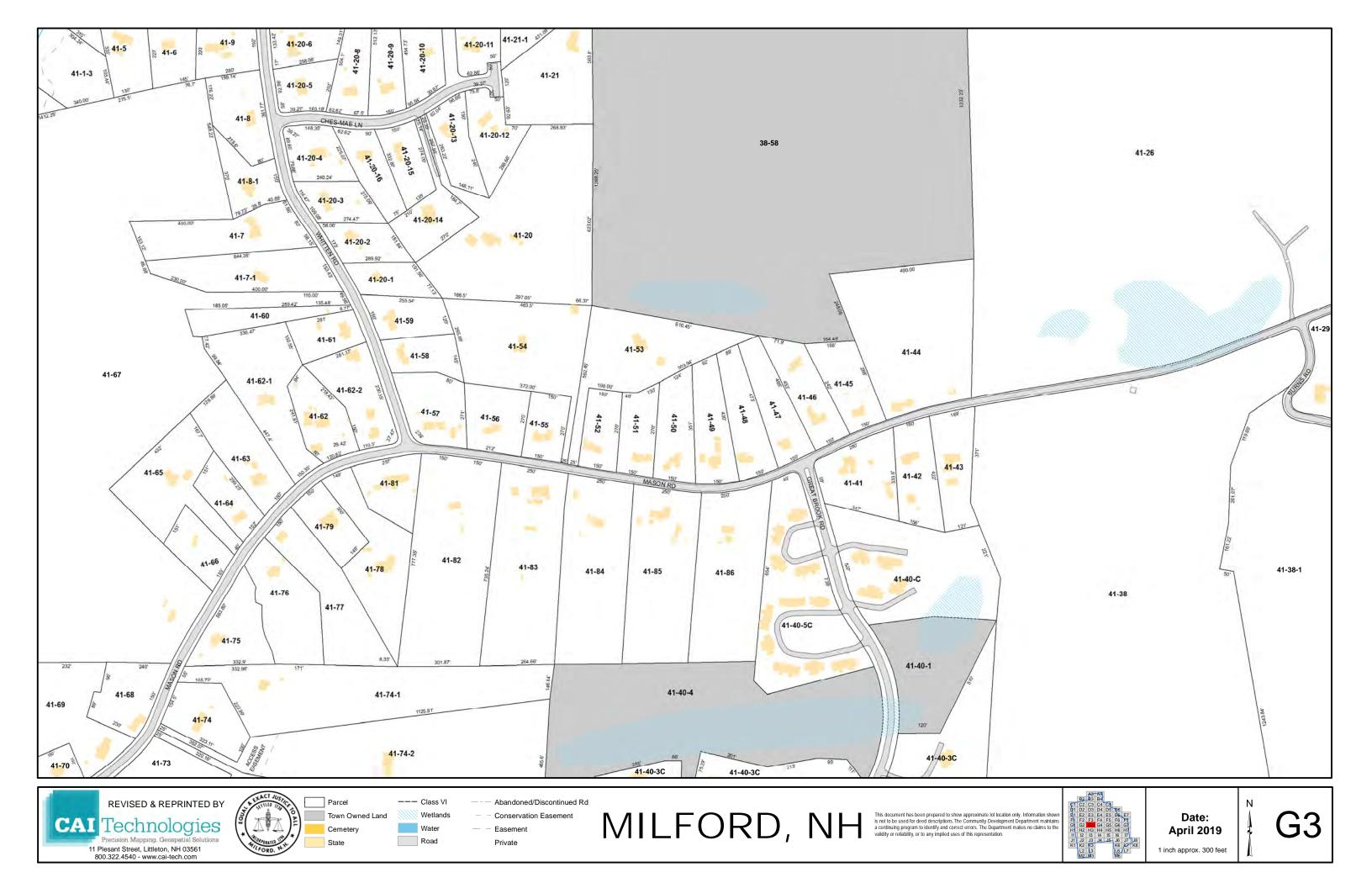


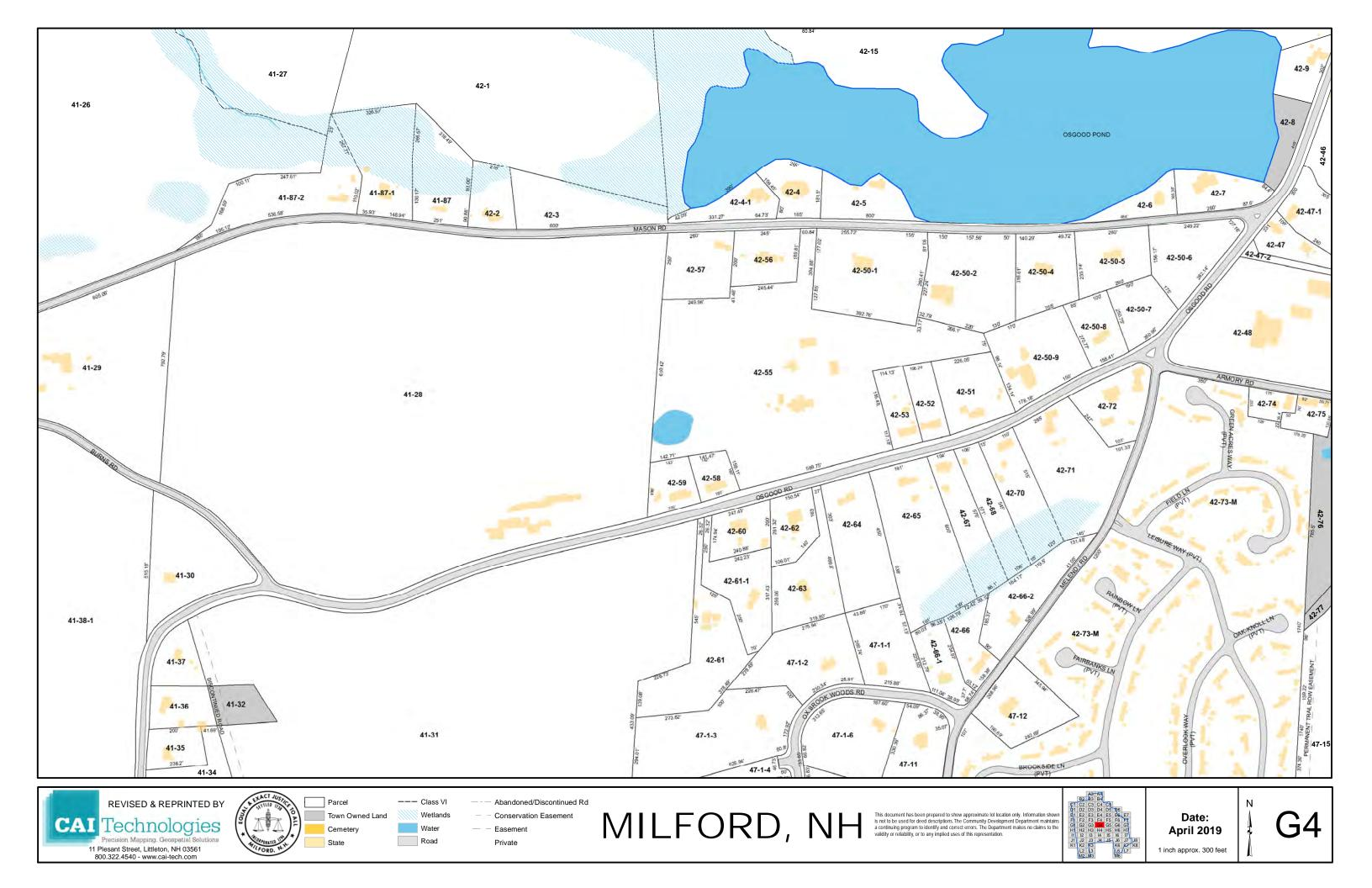


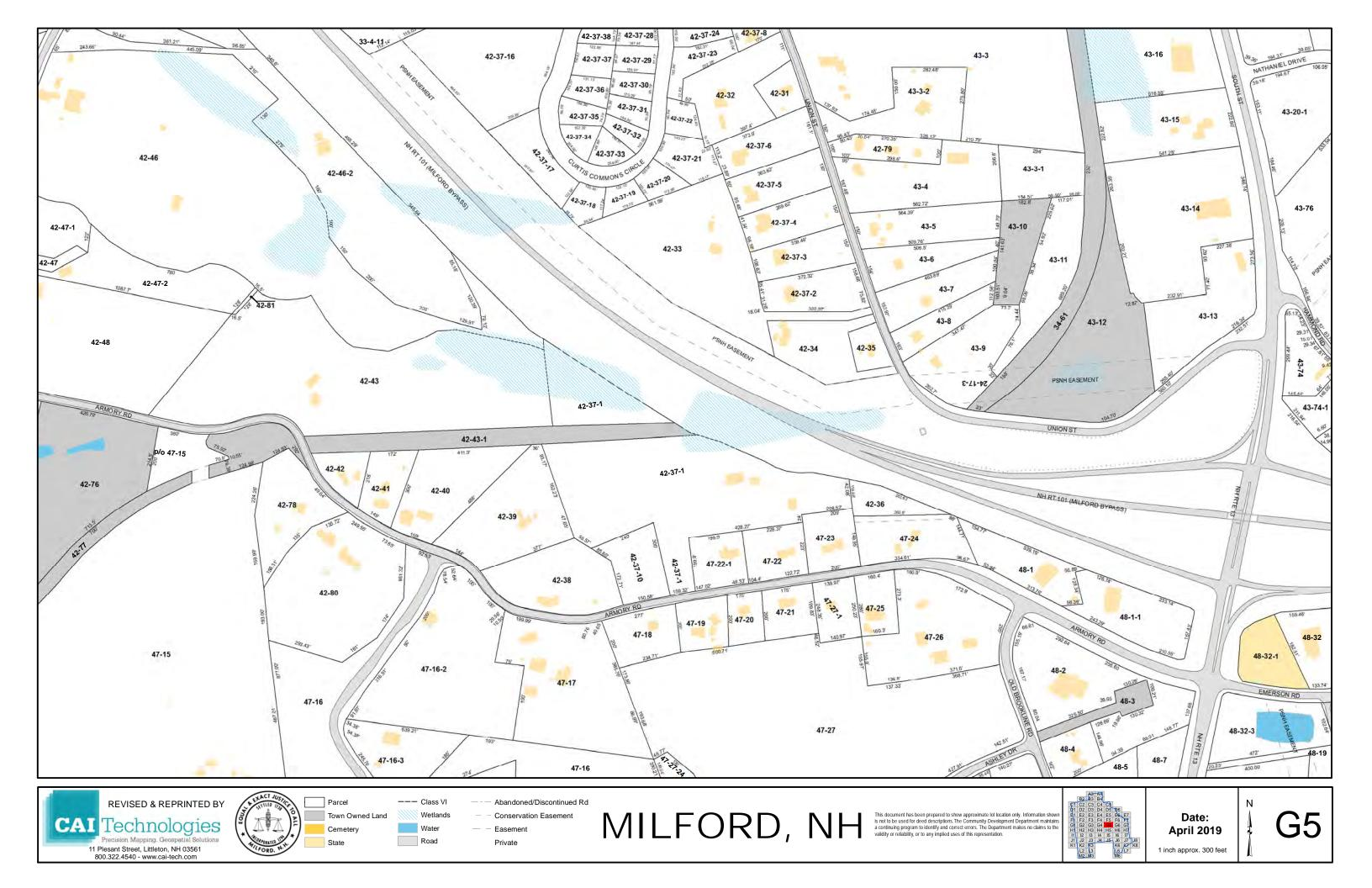


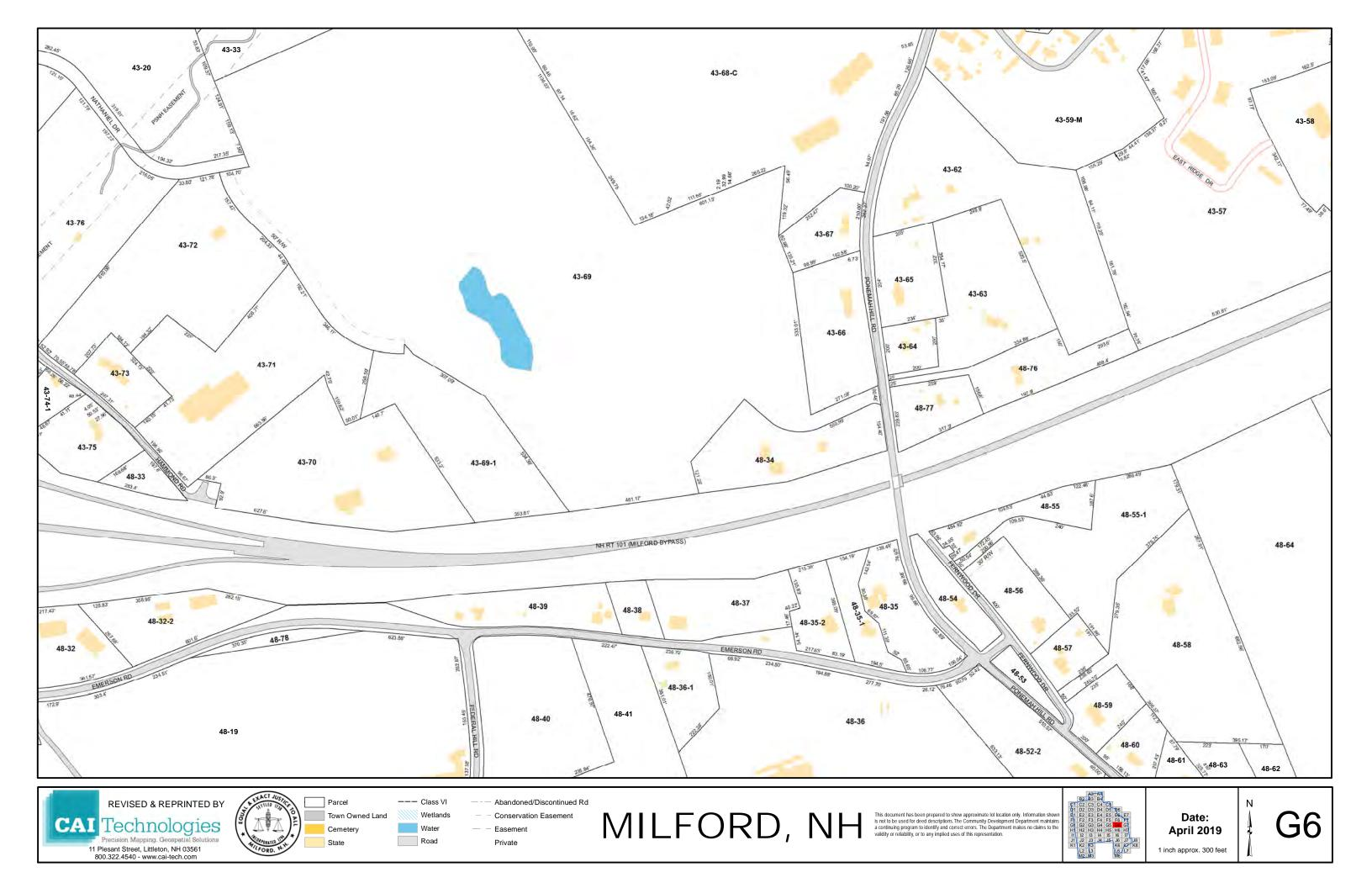


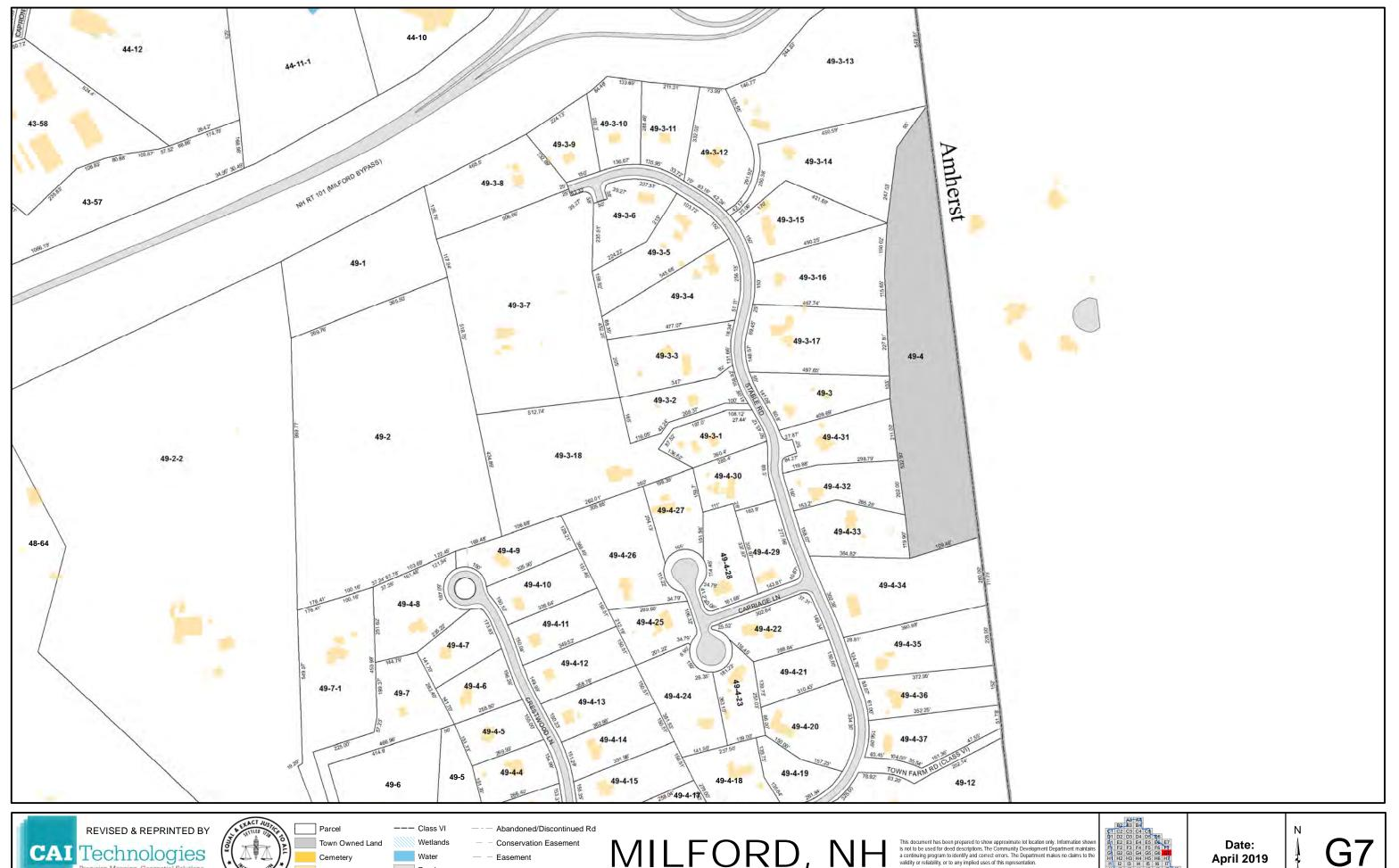











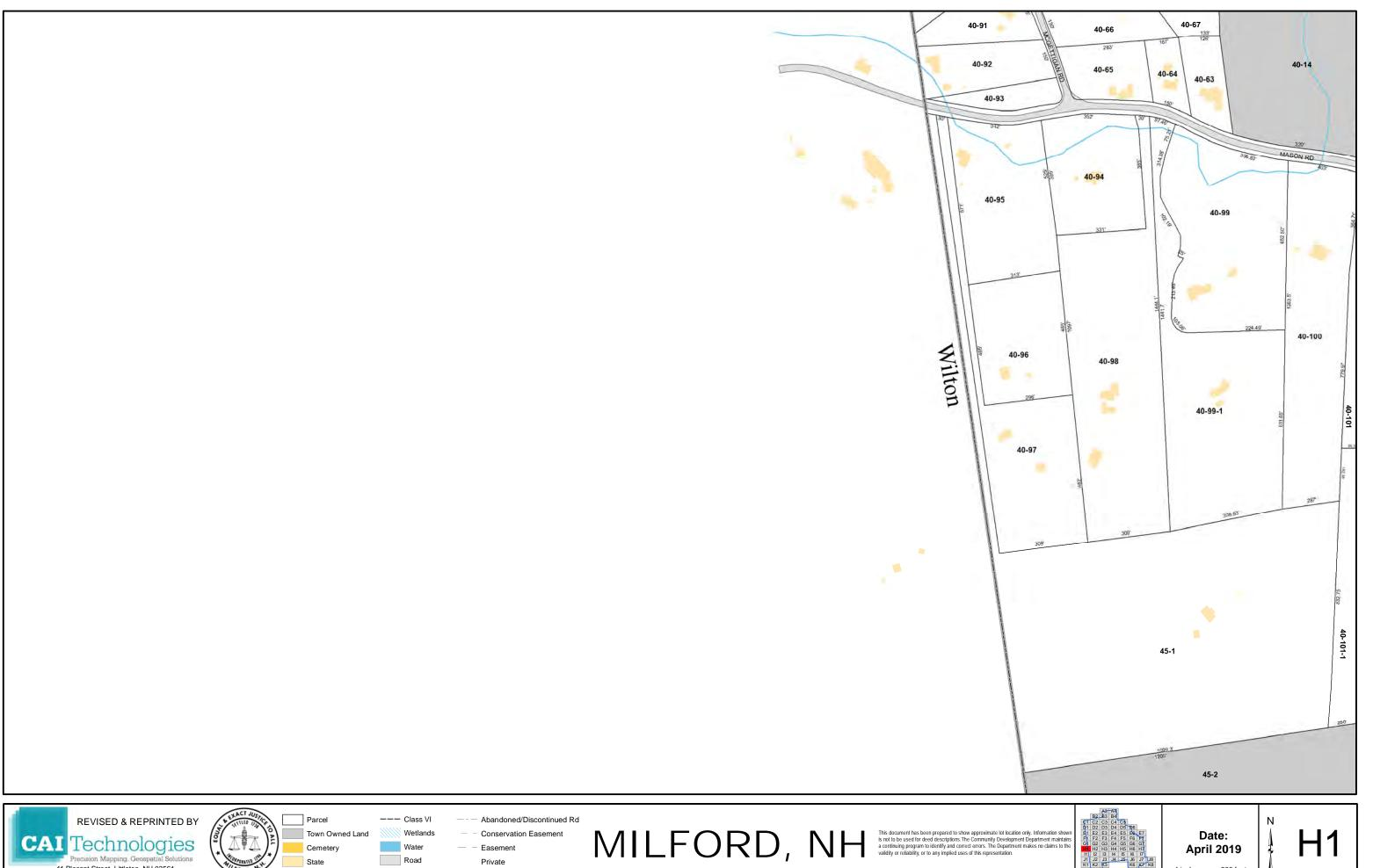






MILFORD, NH



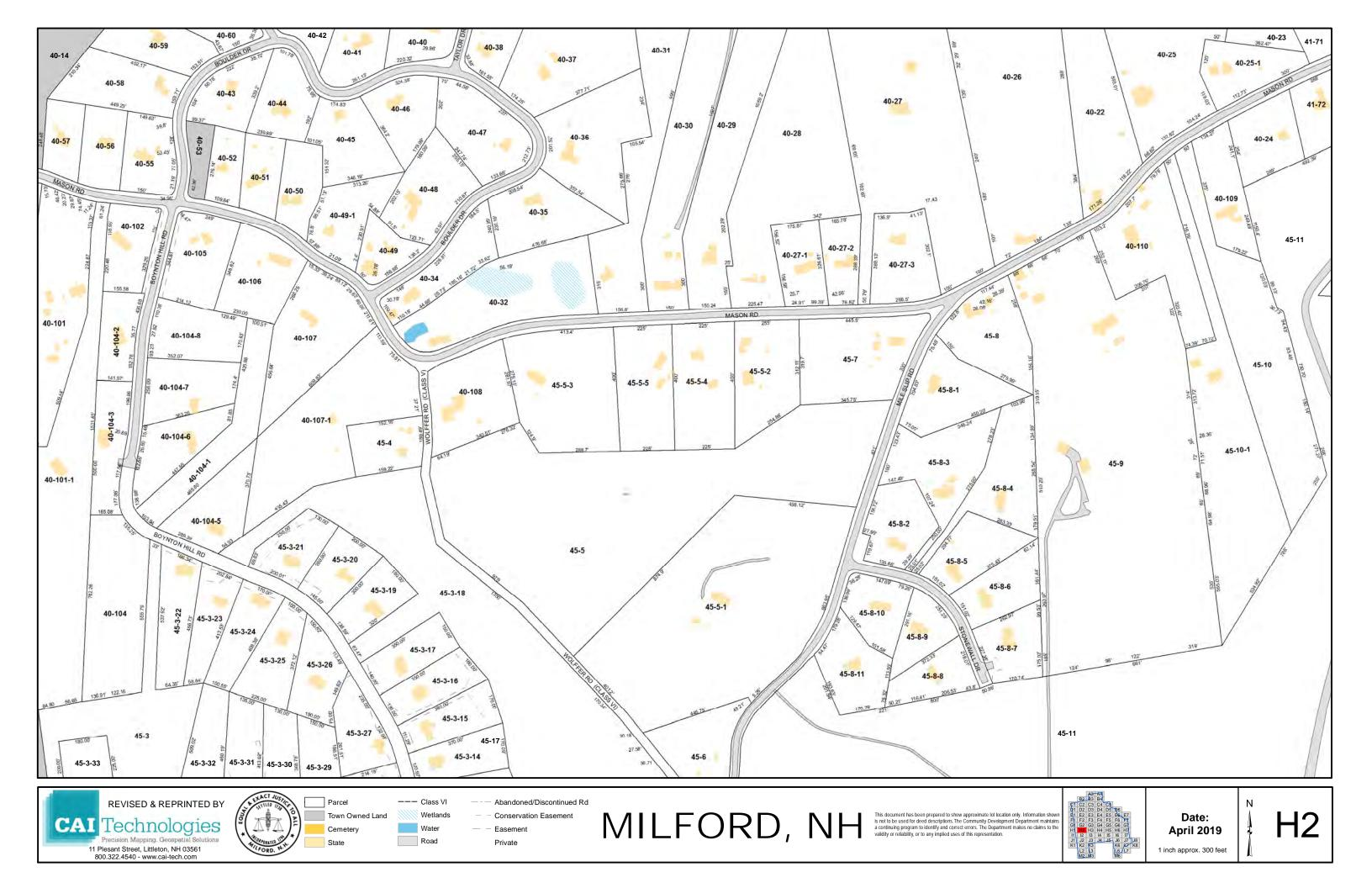


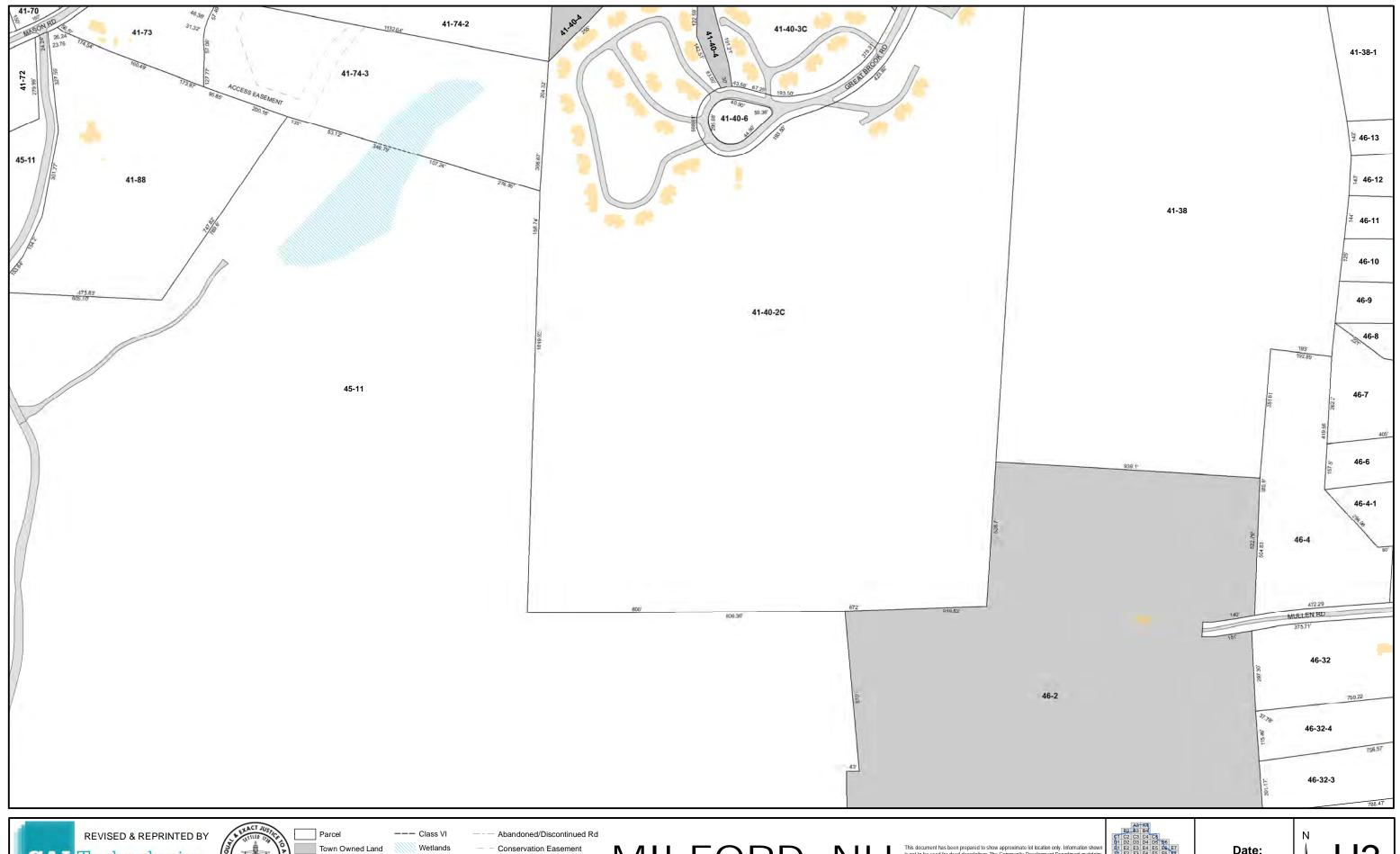
















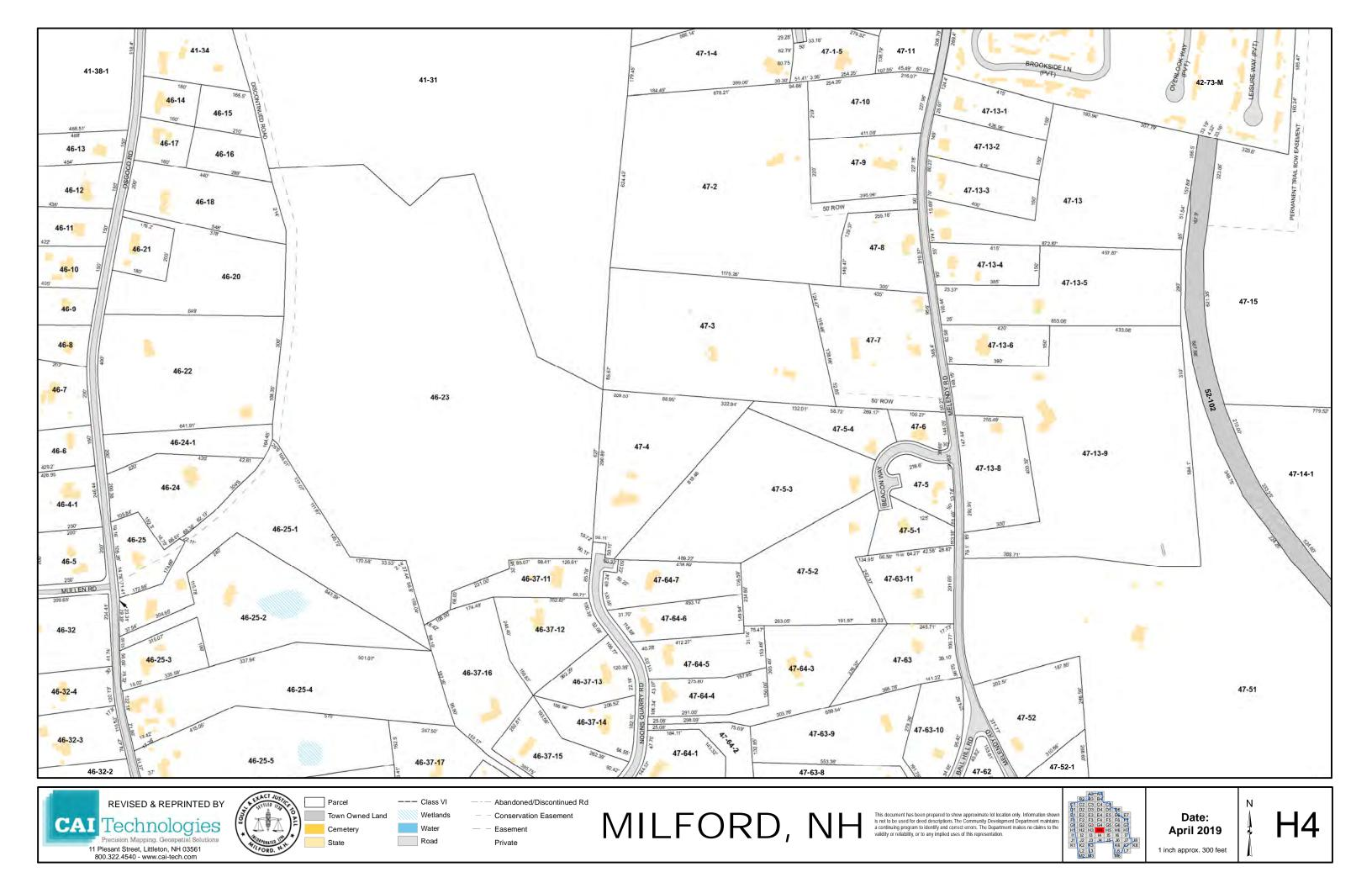


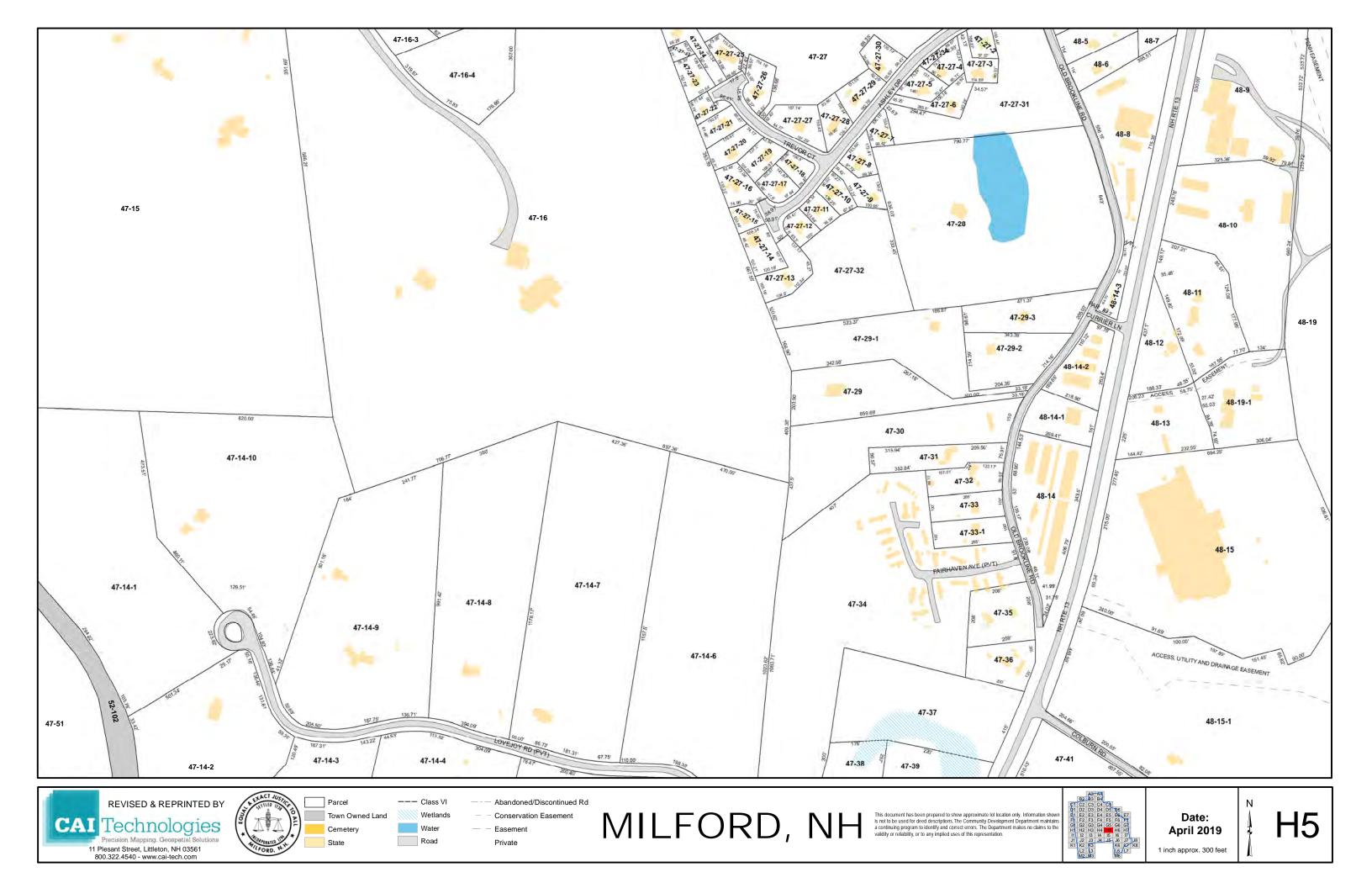
This document has been prepared to show approximate lot location only. Information shown is not to be used for deed descriptions. The Community Development Department maintains a continuing program to identify and correct errors. The Department makes no claims to the validity or reliability, or to any implied uses of this representation.

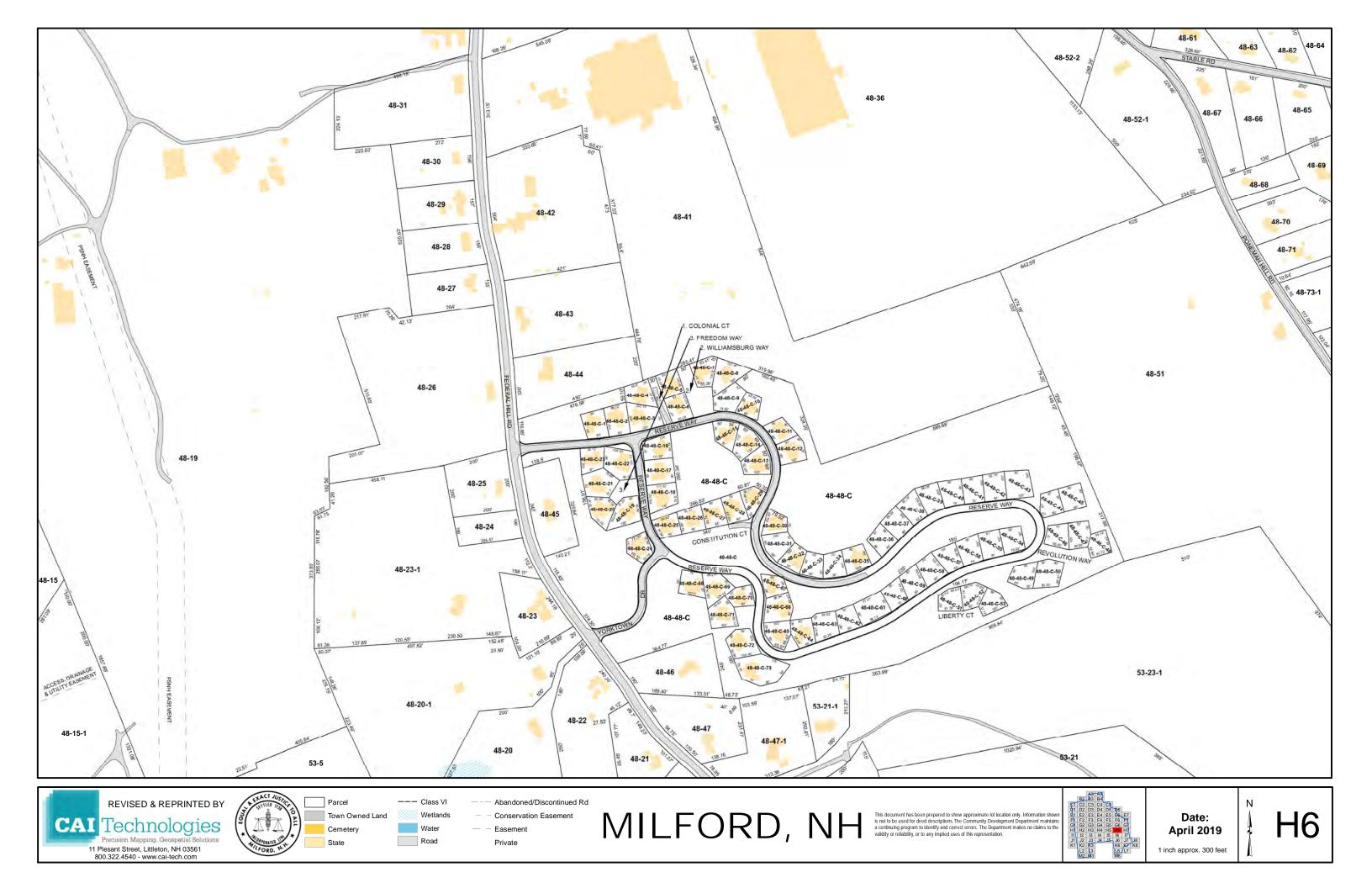


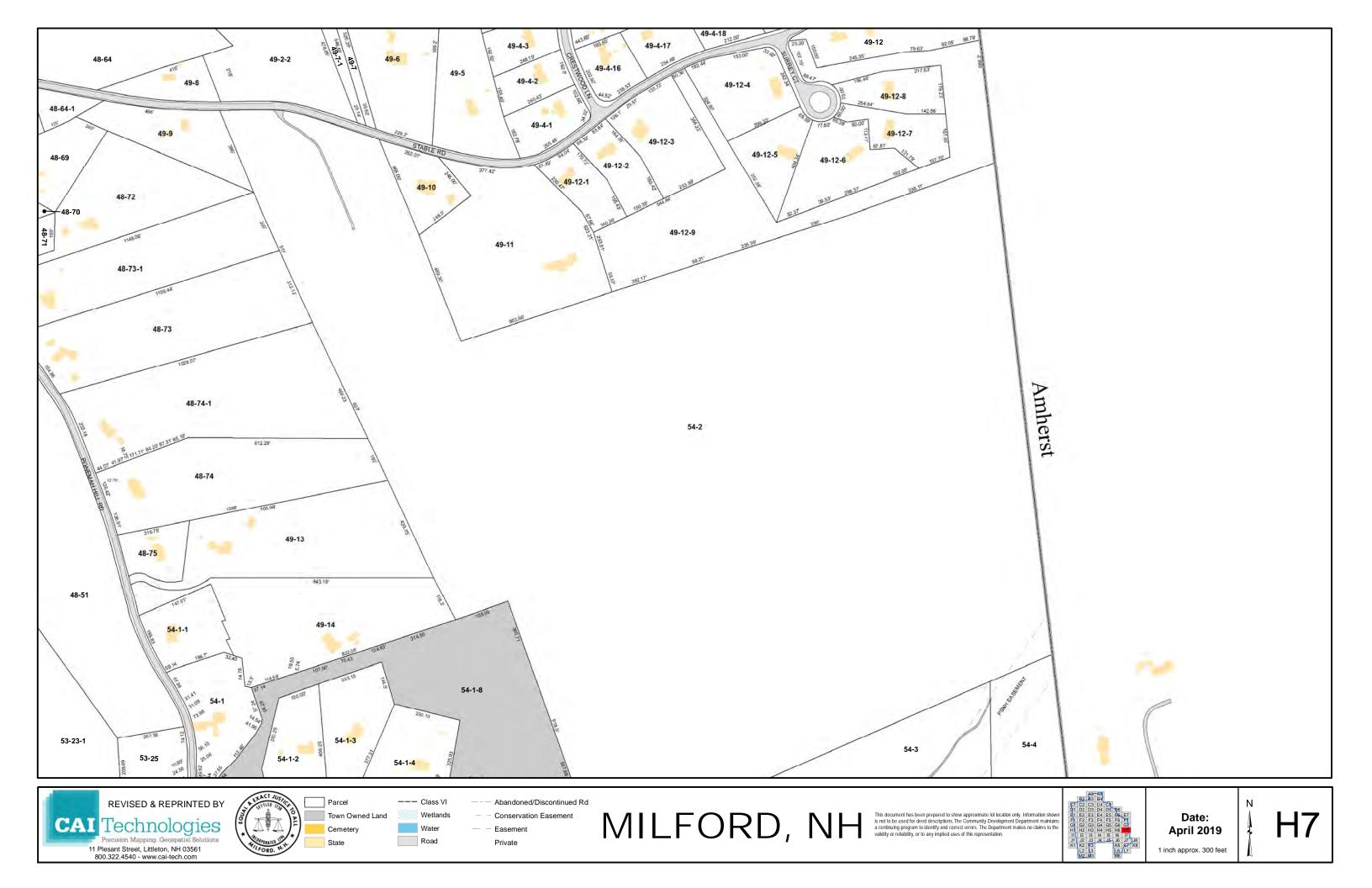


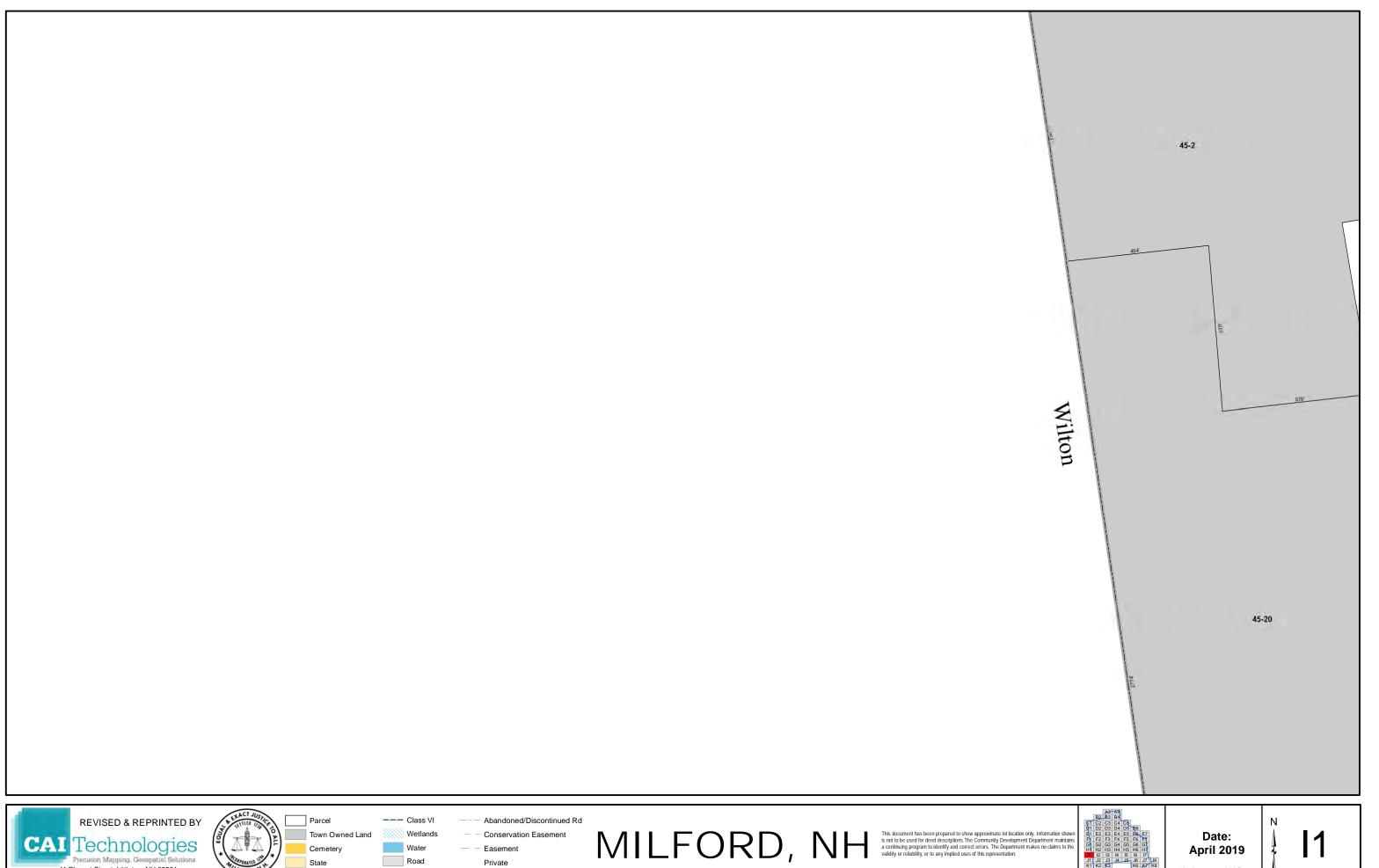
Date: April 2019 1 inch approx. 300 feet












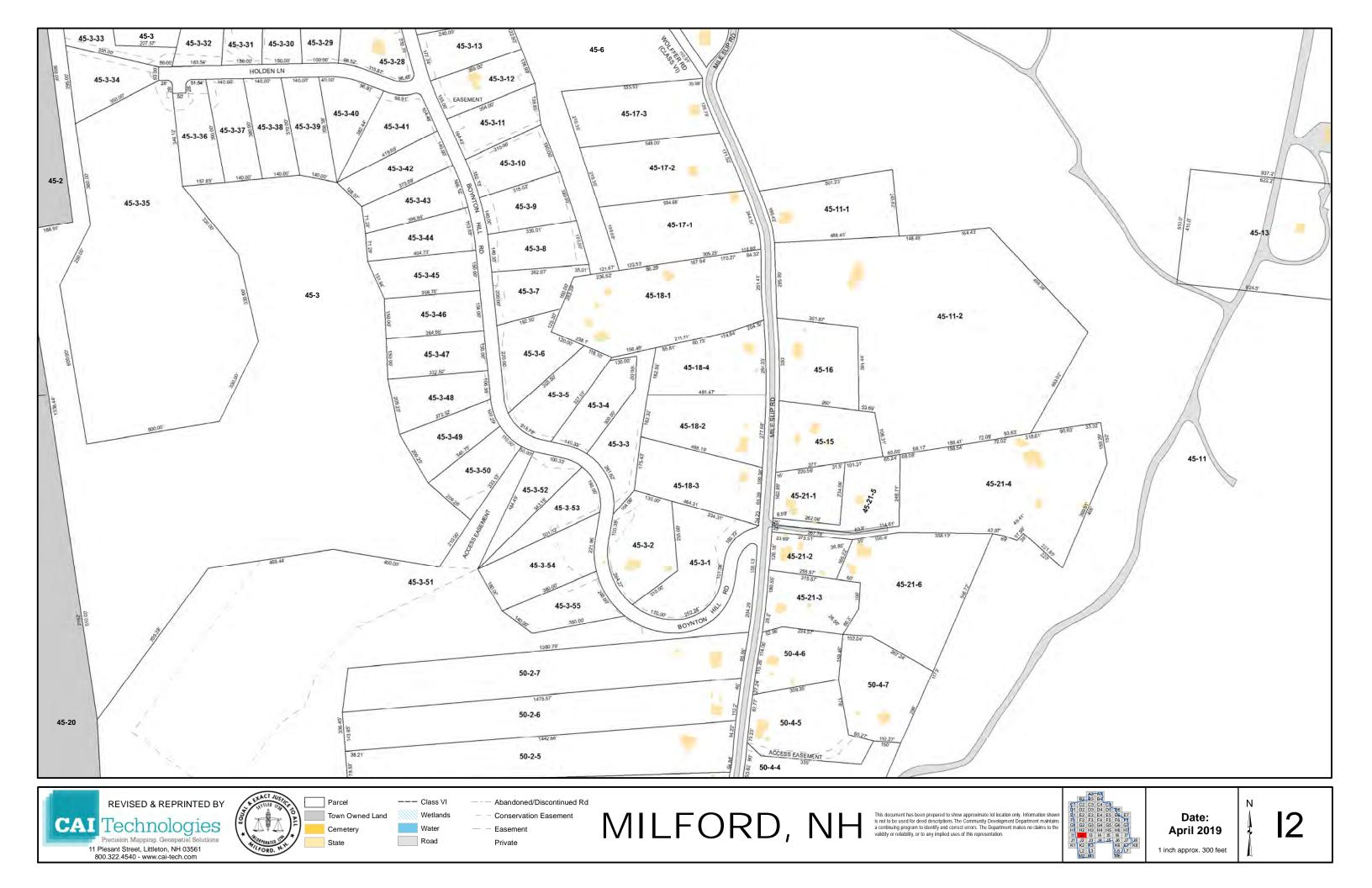


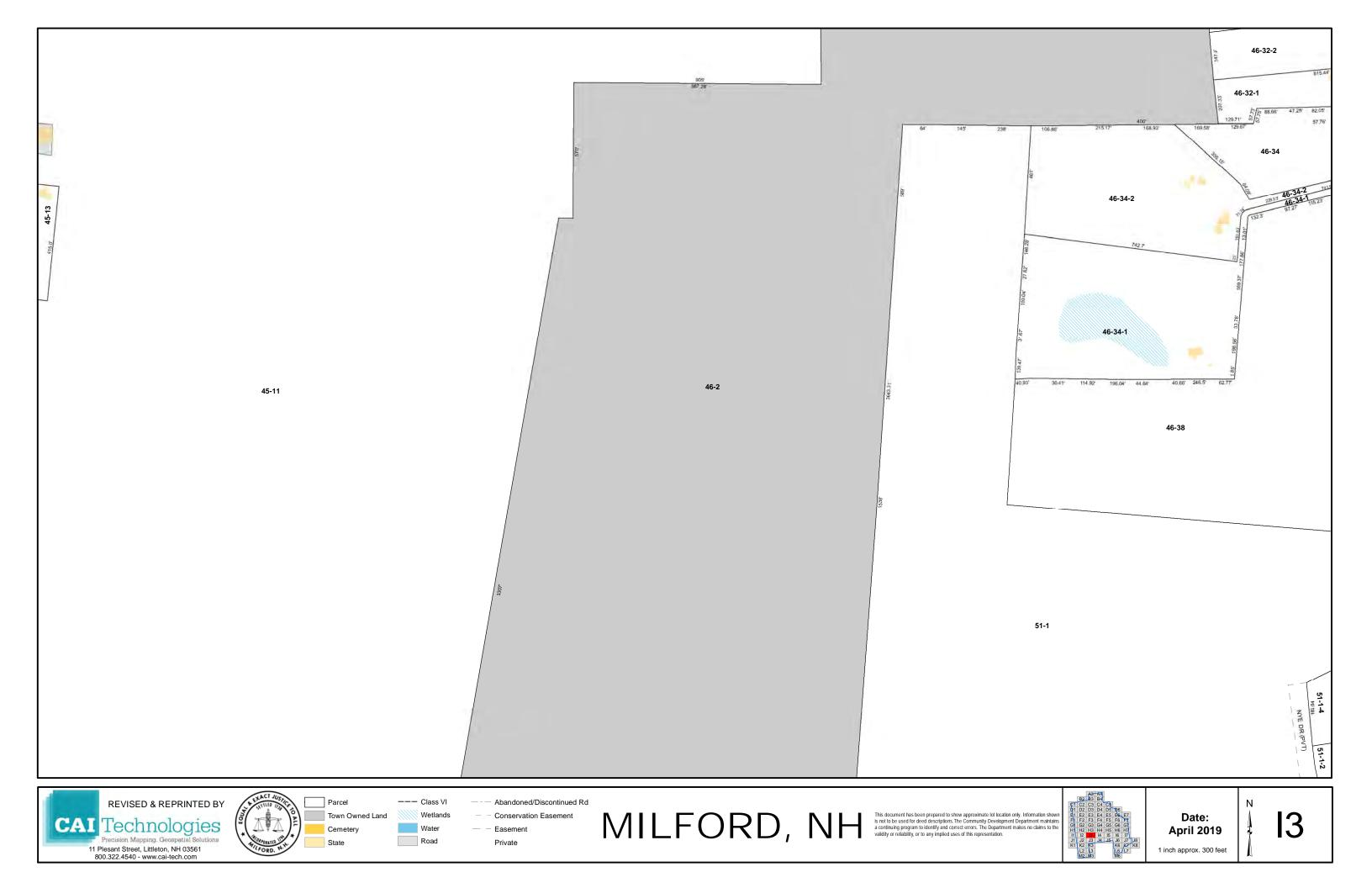


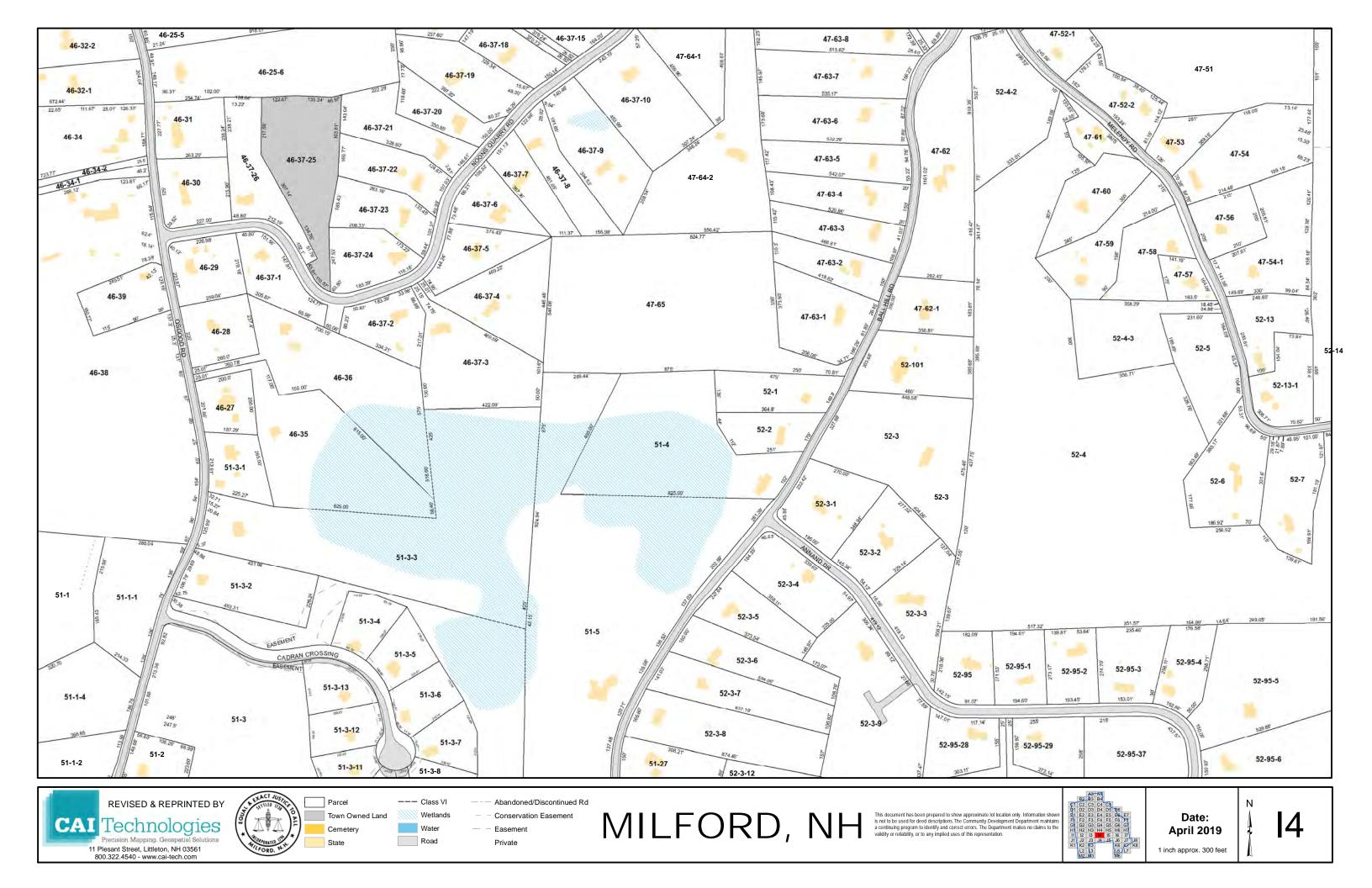


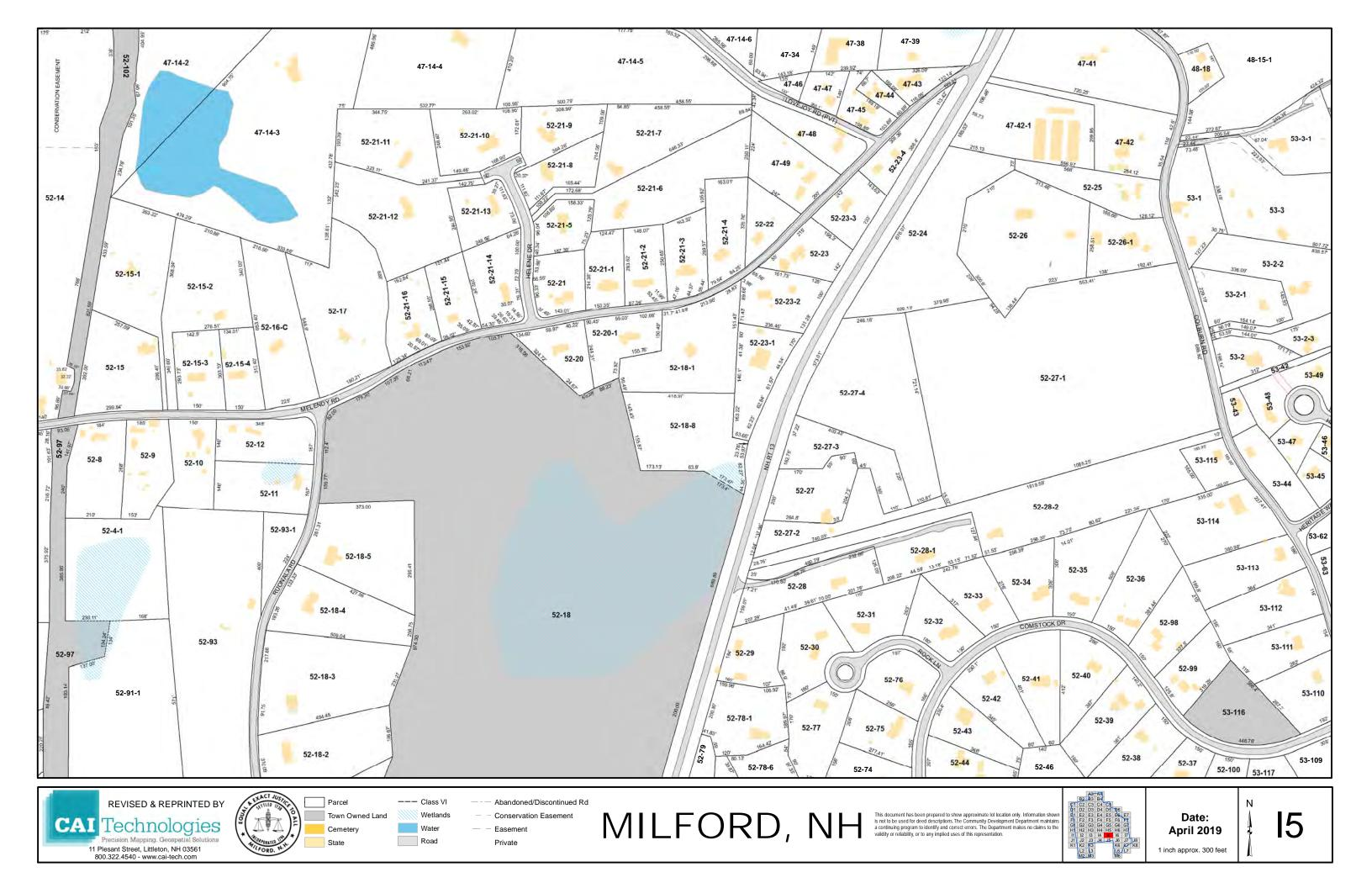


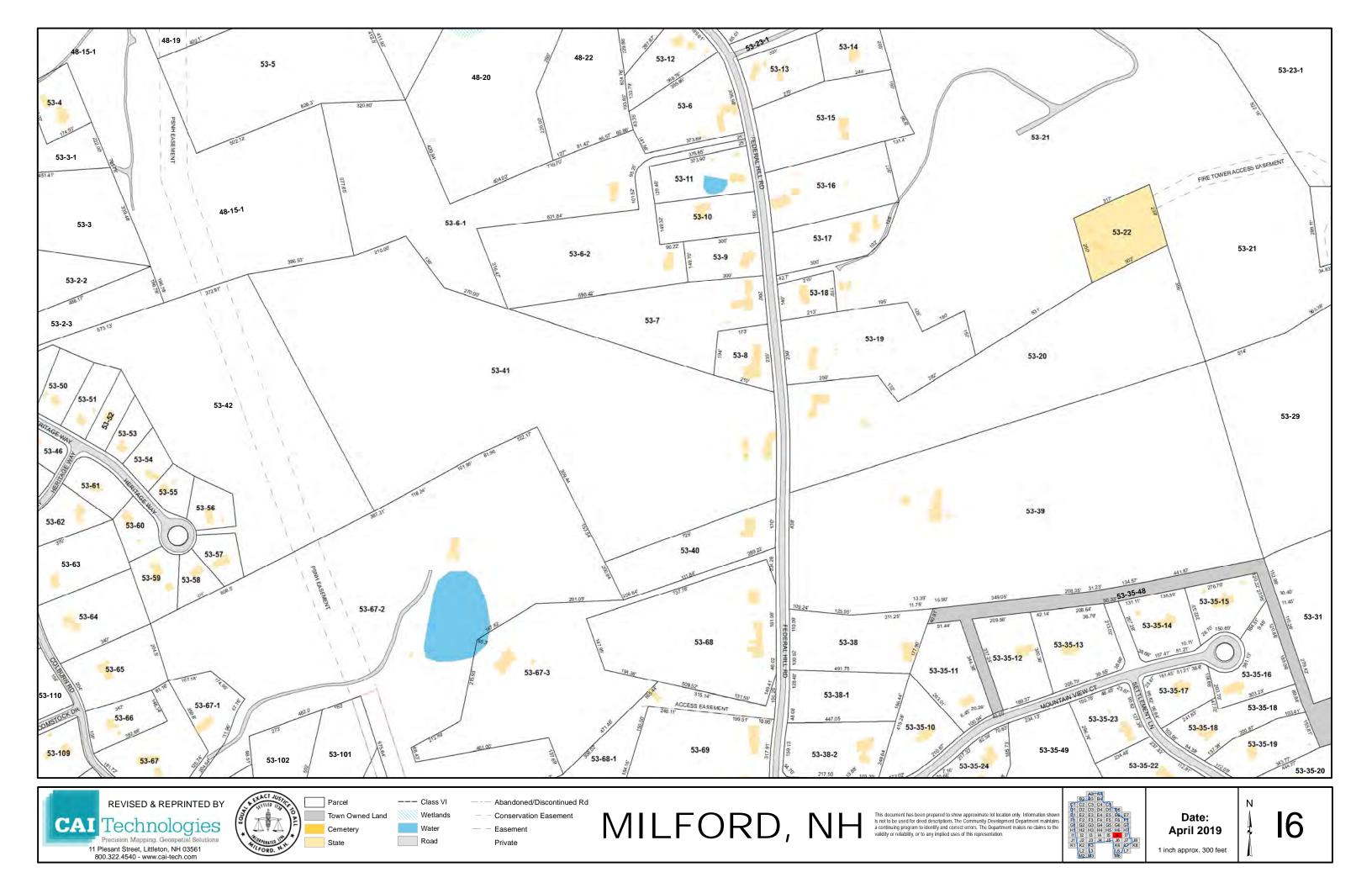


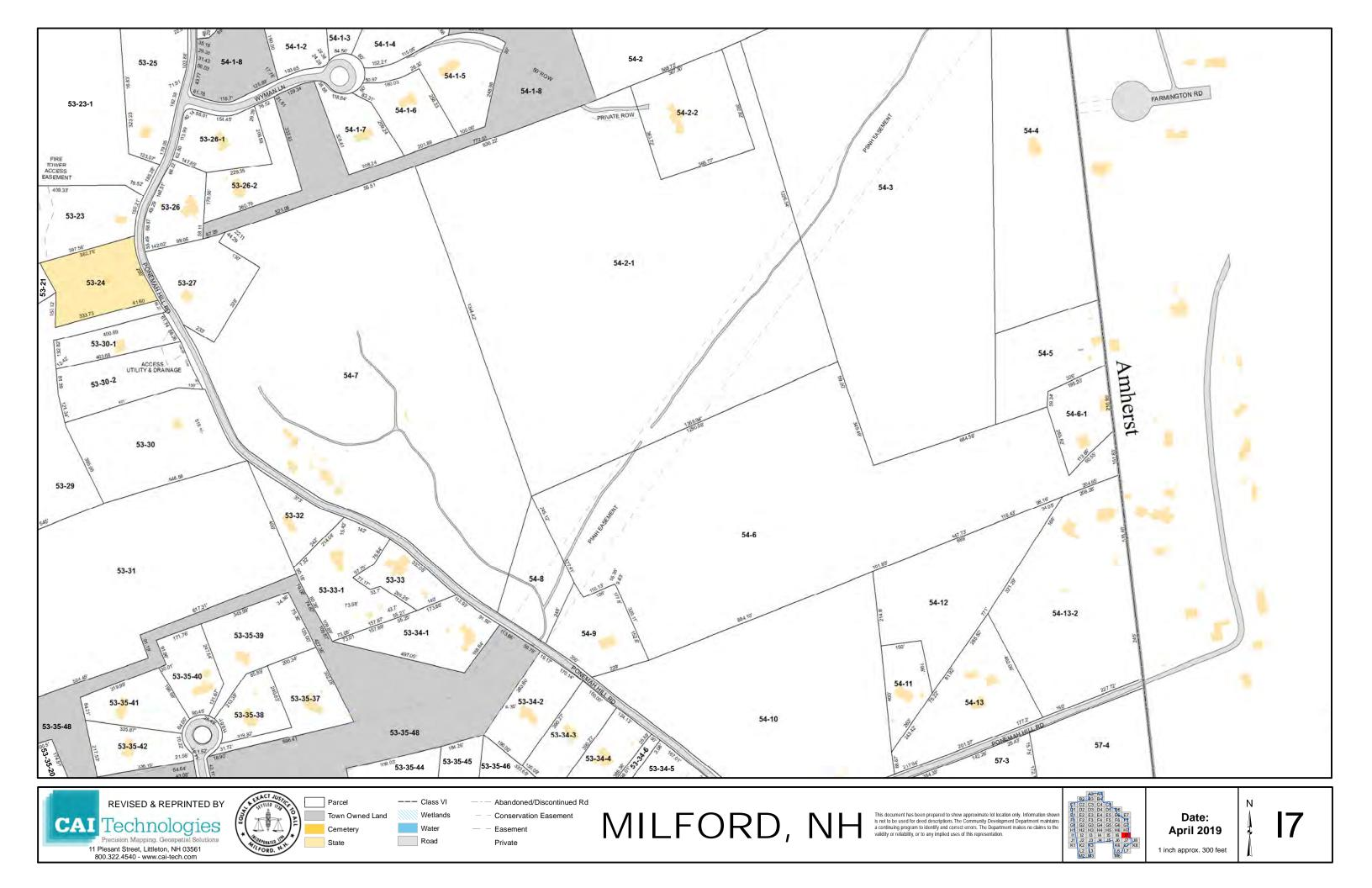


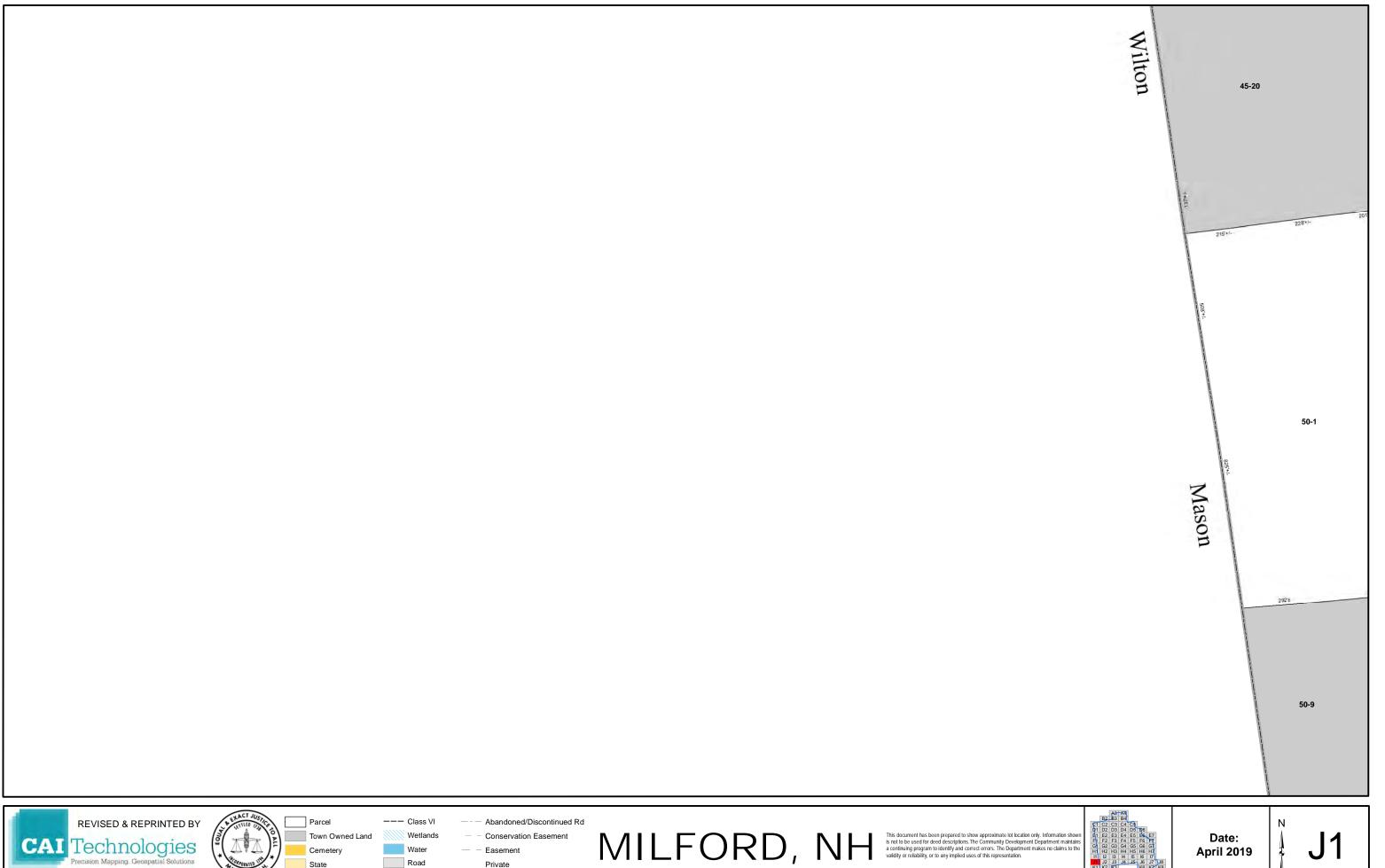















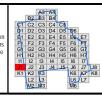


Easement

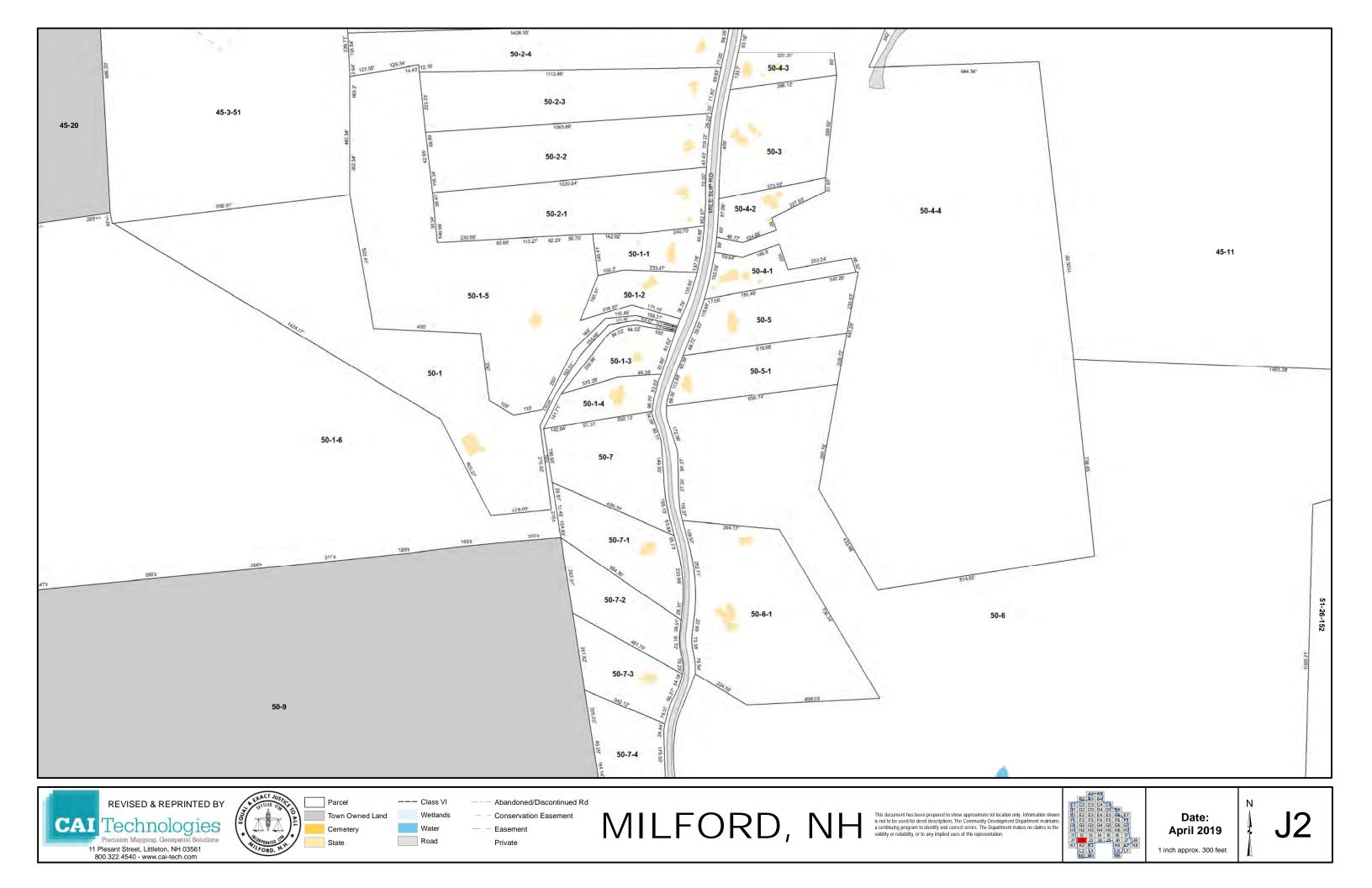
Private

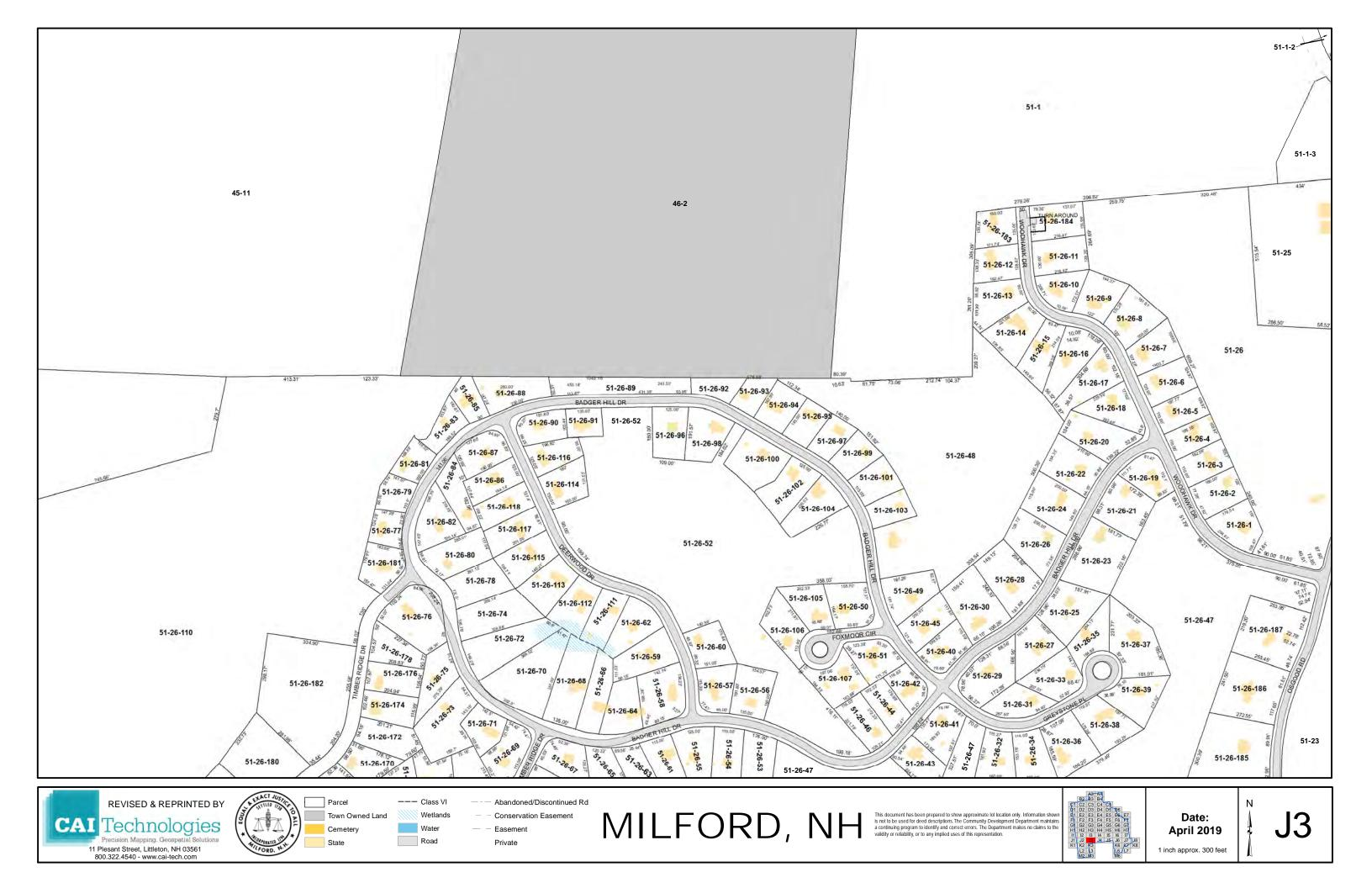


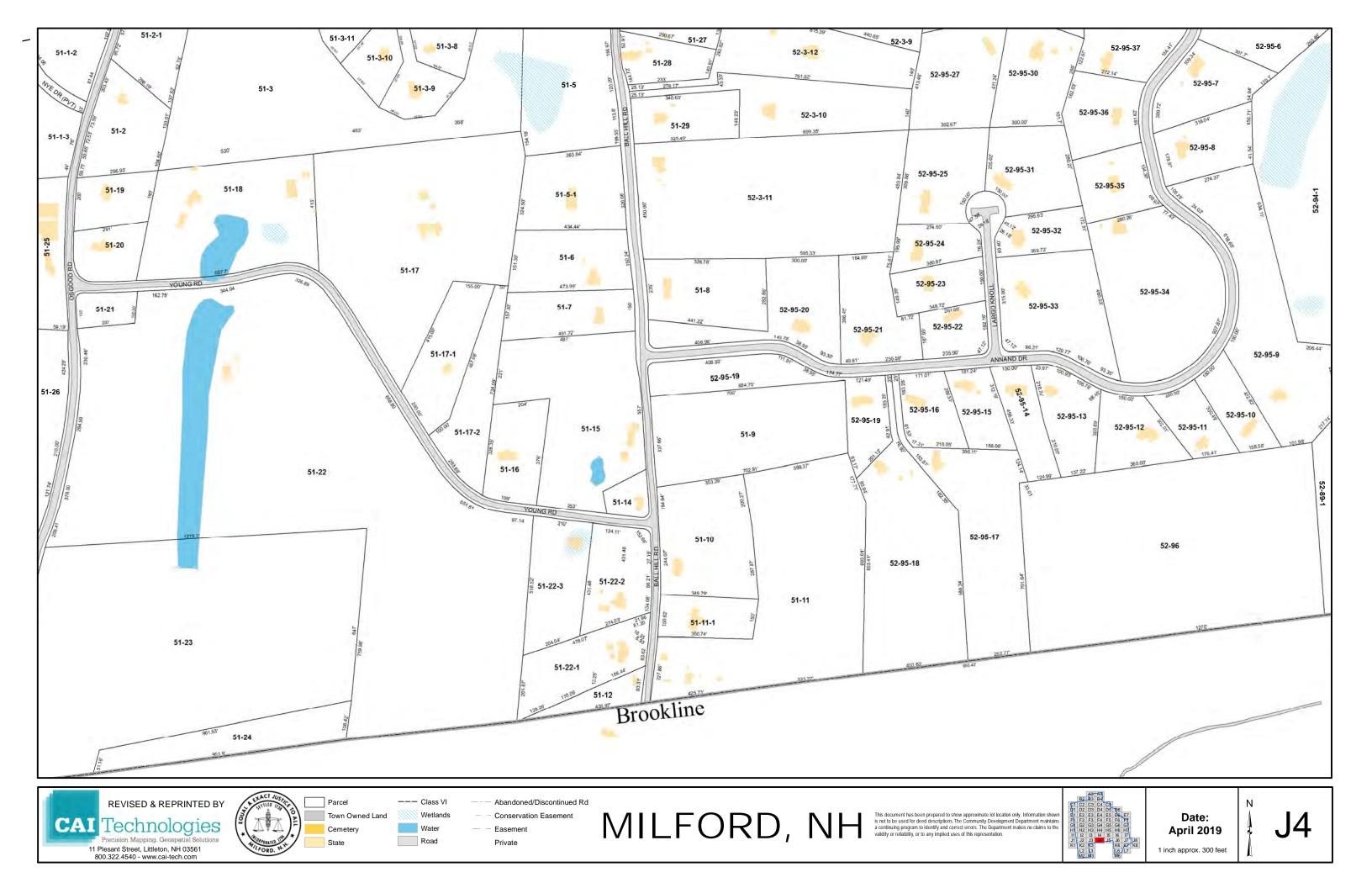


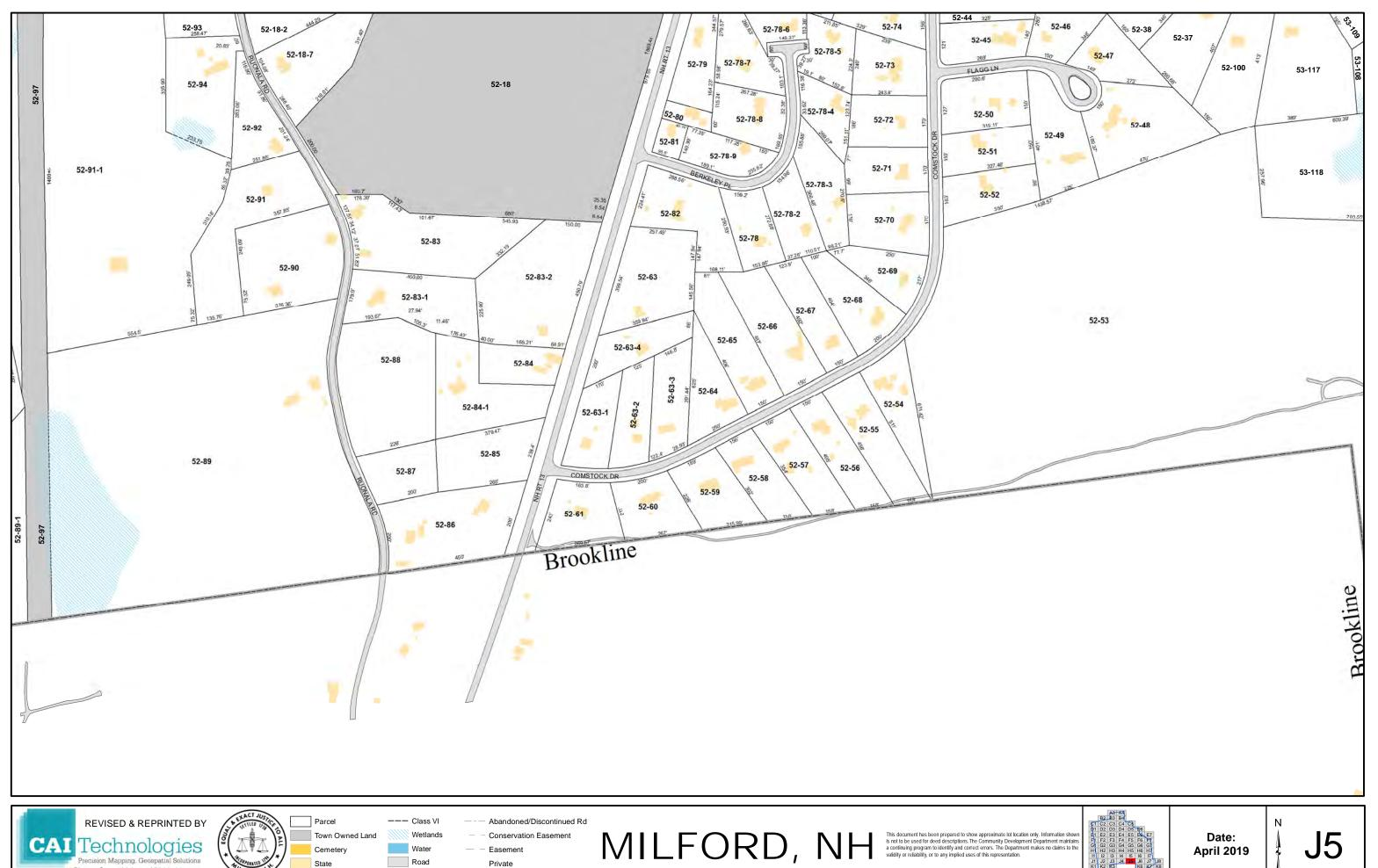


Date: April 2019






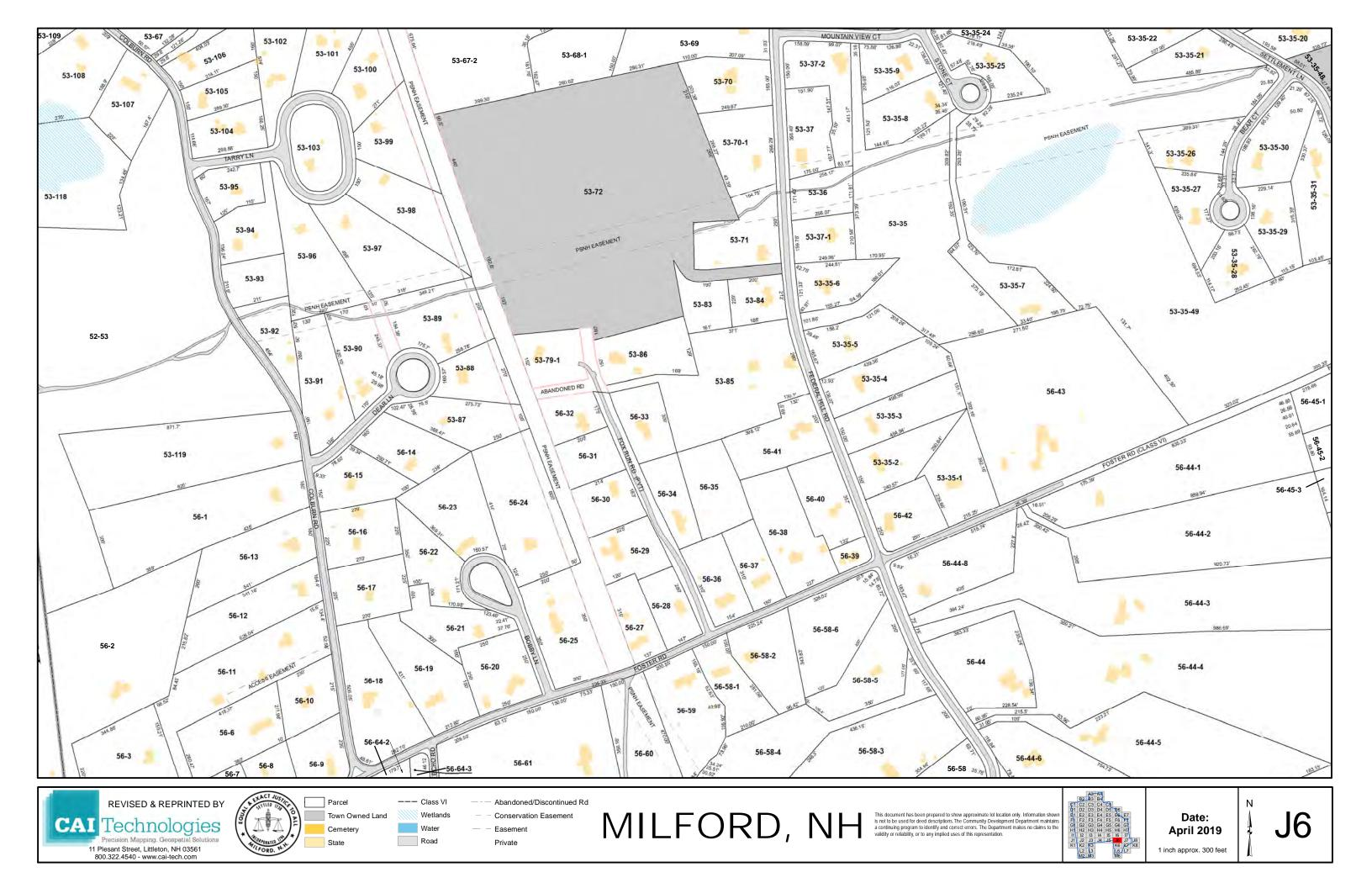


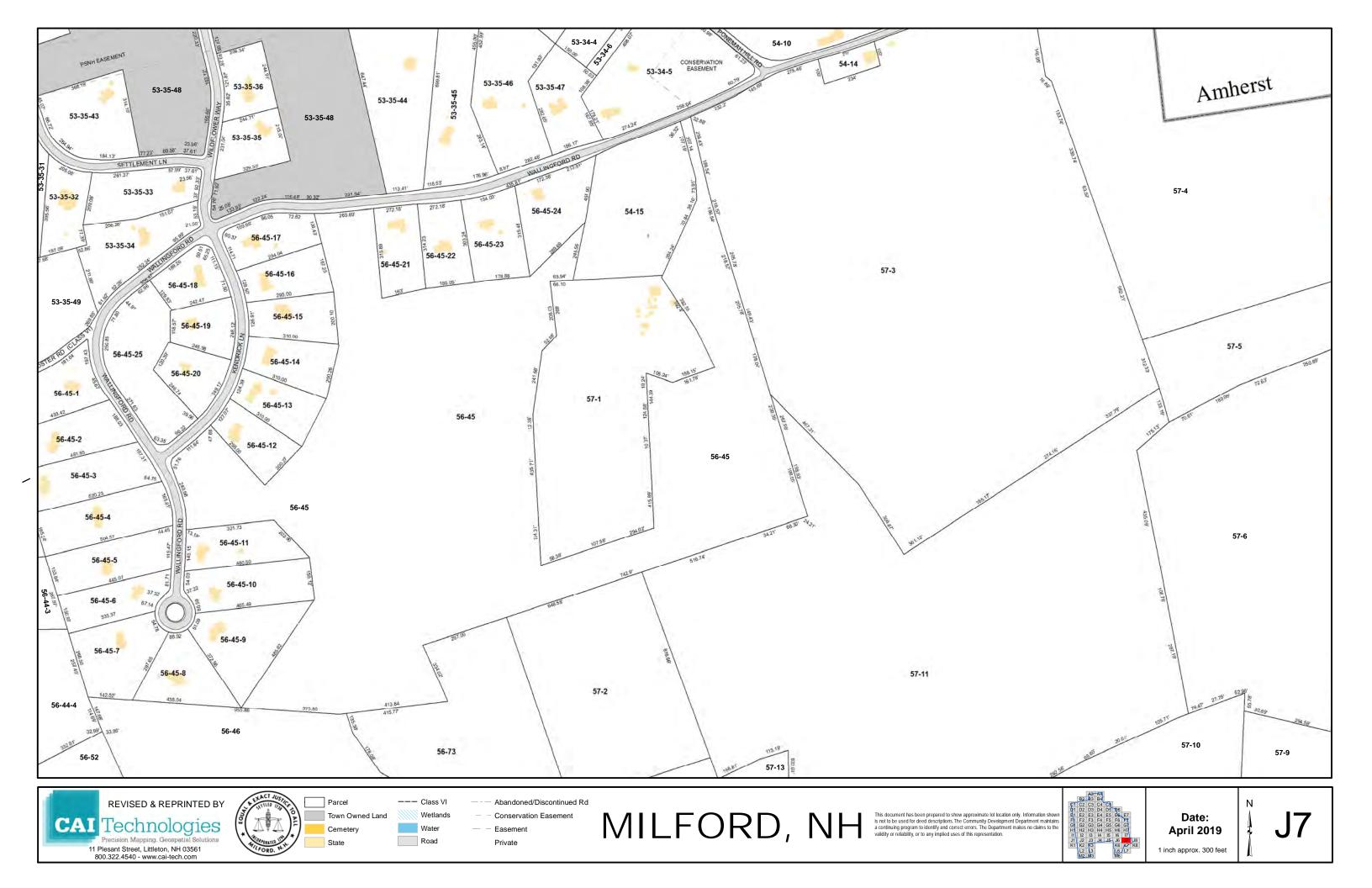












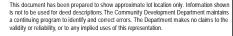
















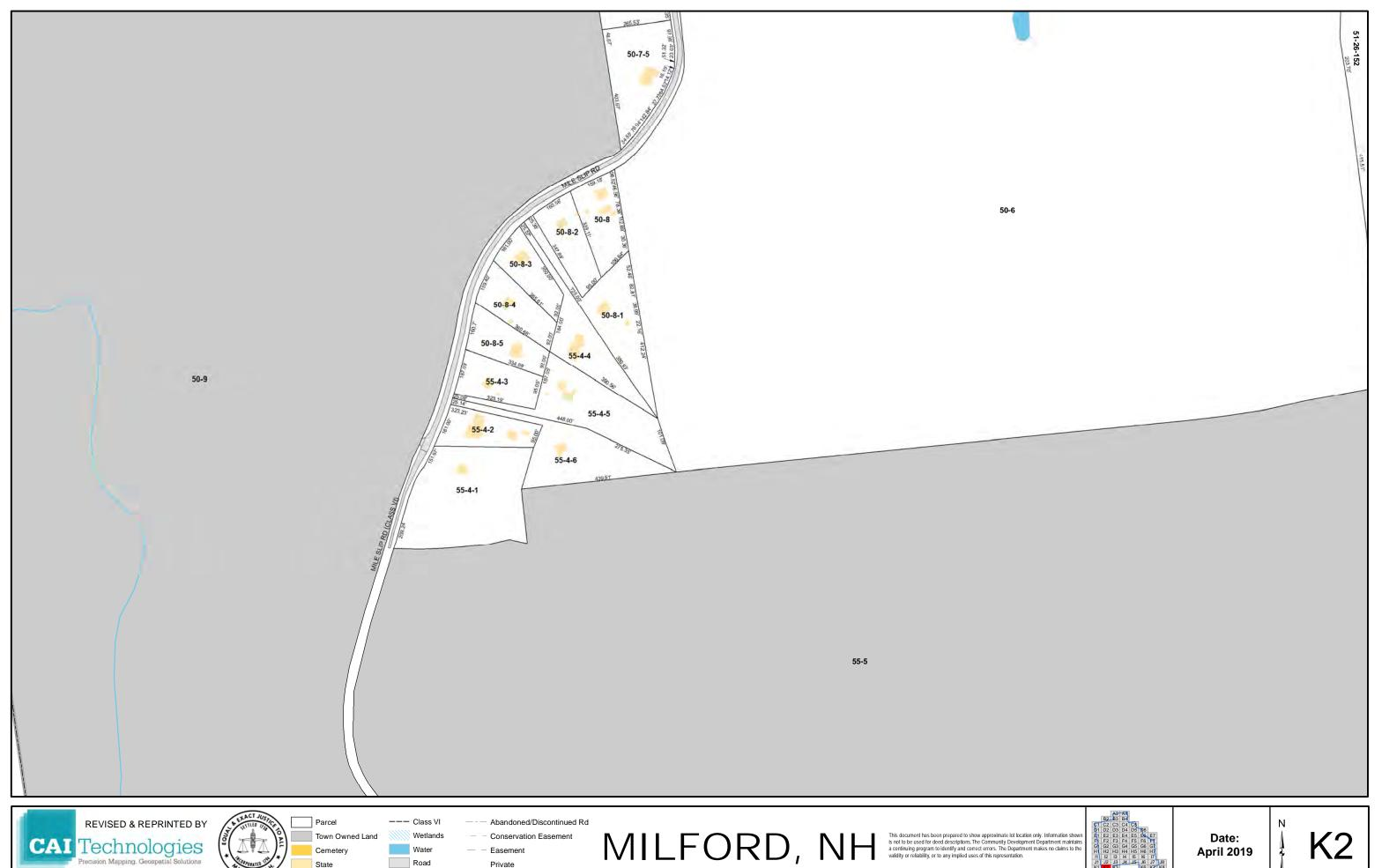
April 2019














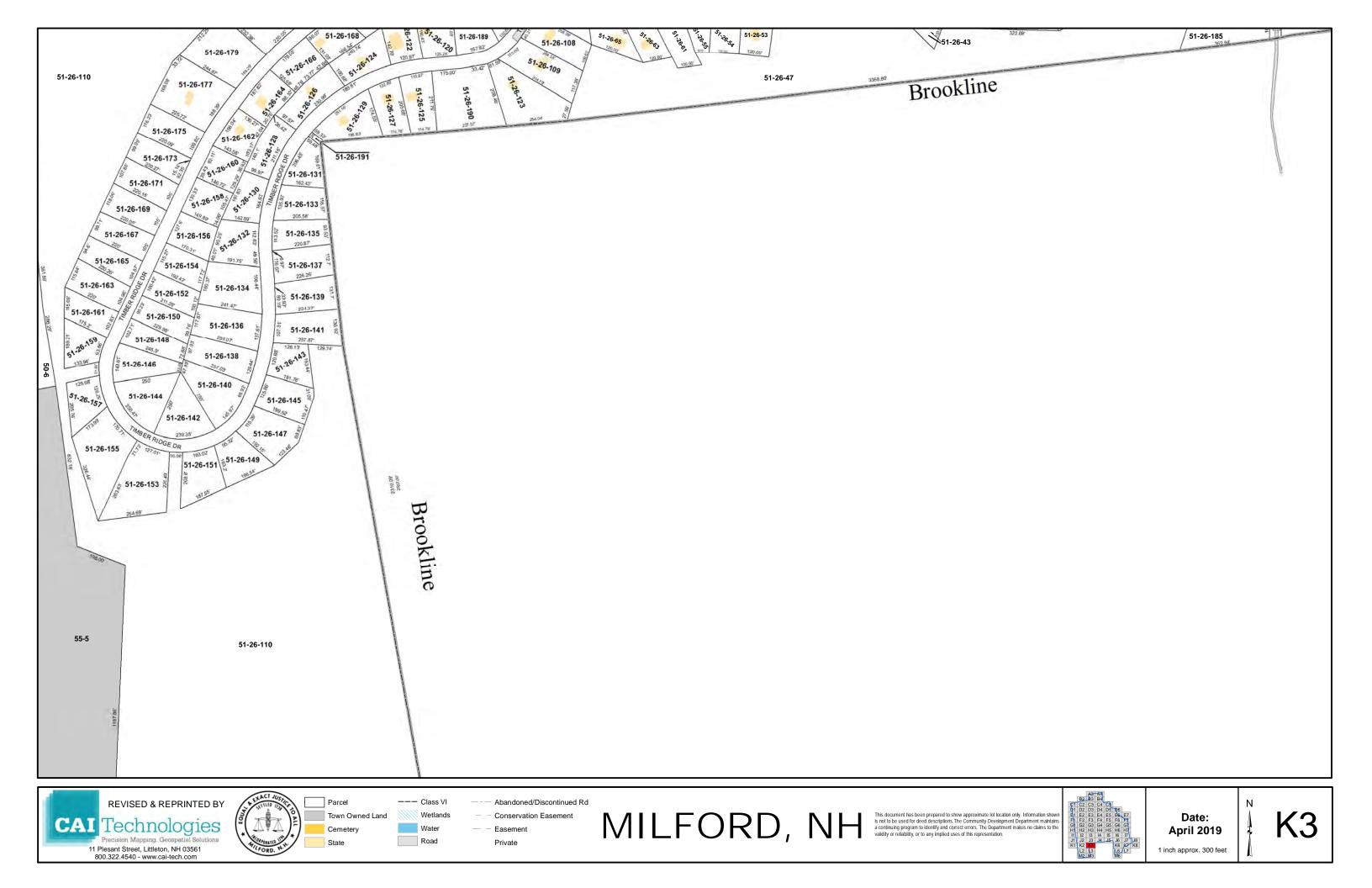


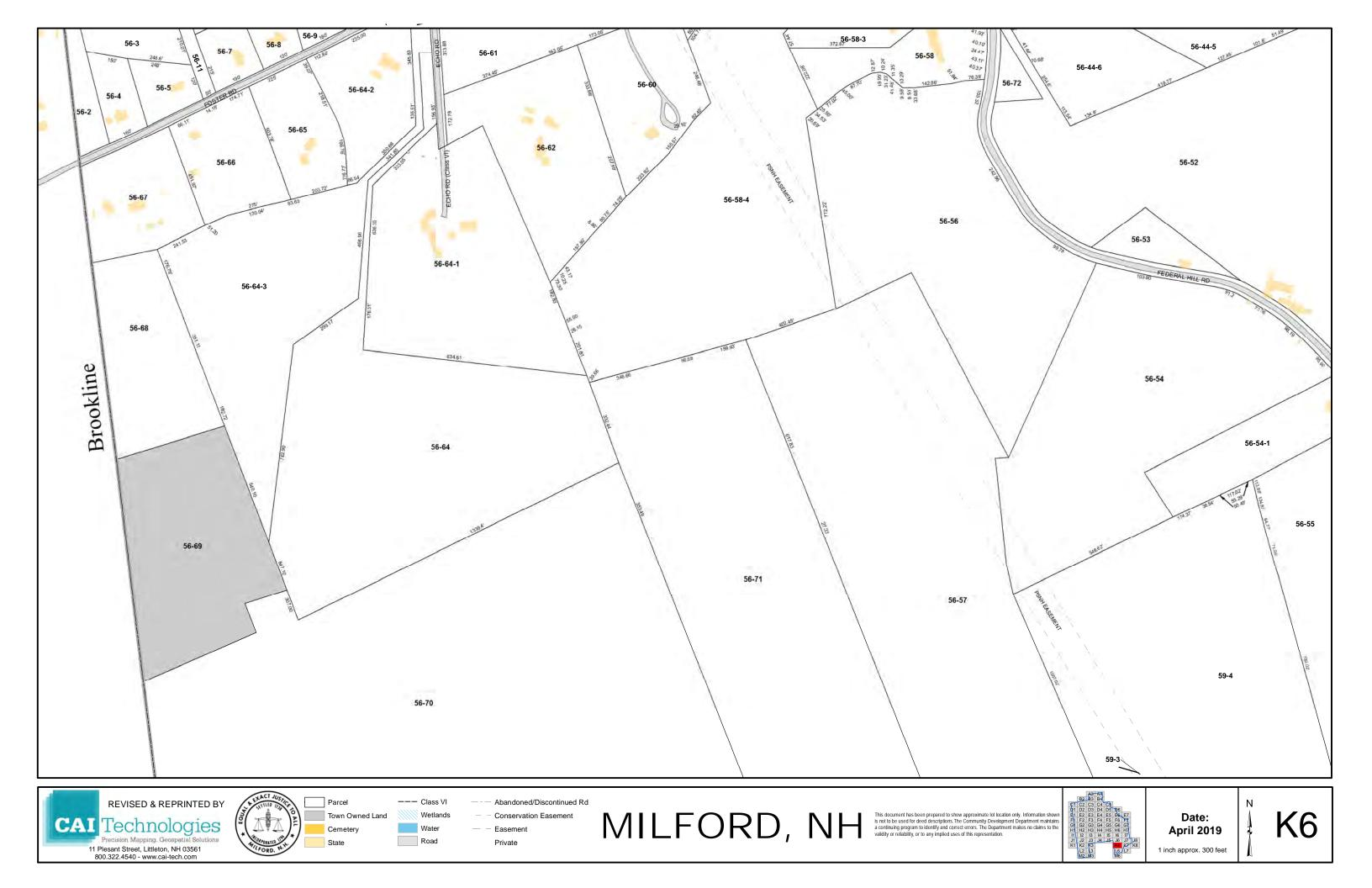


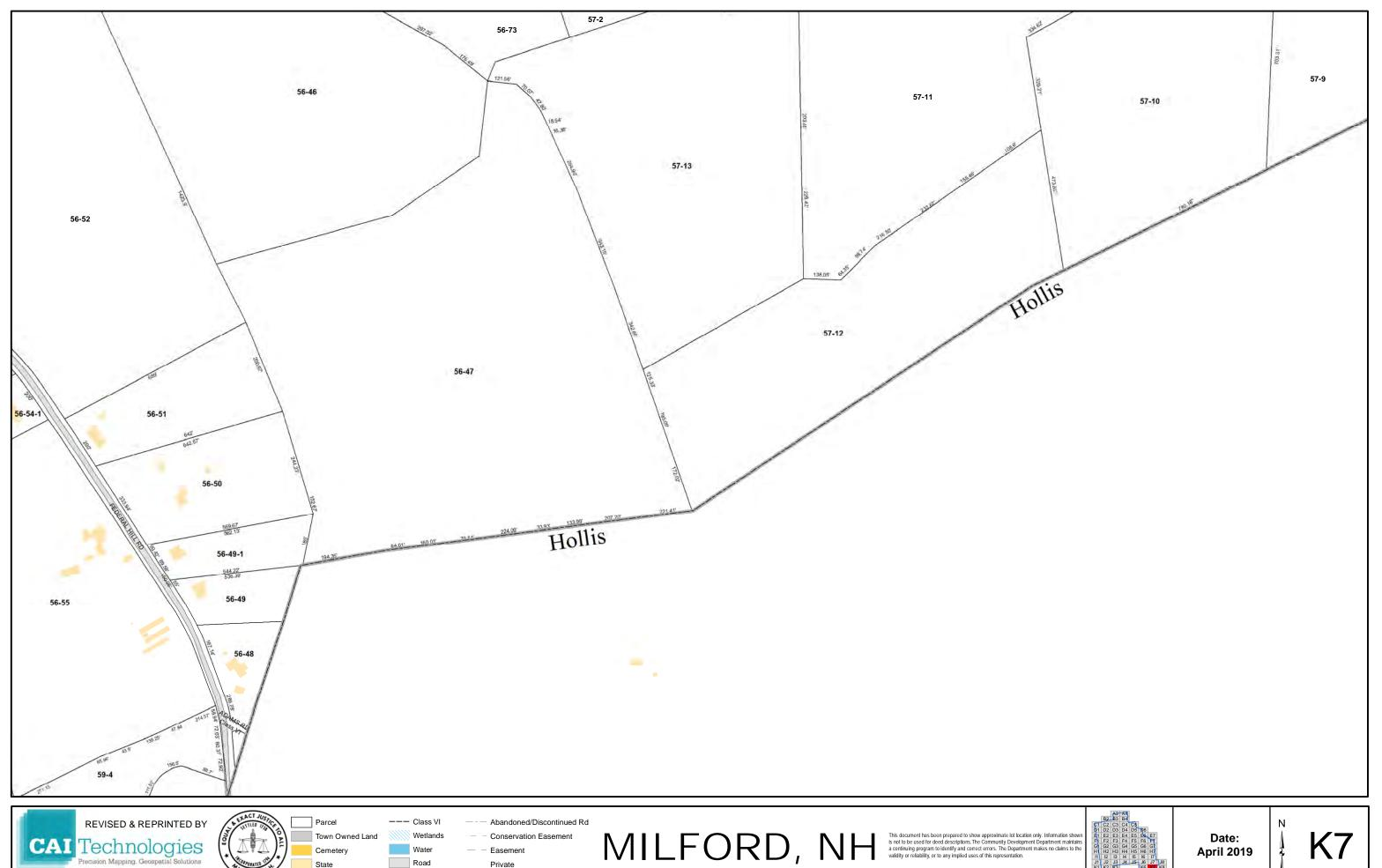
























April 2019

1 inch approx. 300 feet

K7







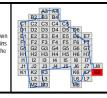
Road

Private

- Easement

This document has been prepared to show approximate lot location only. Information shown is not to be used for deed descriptions. The Community Development Department maintains a continuing program to identify and correct errors. The Department makes no claims to the validity or reliability, or to any implied uses of this representation.

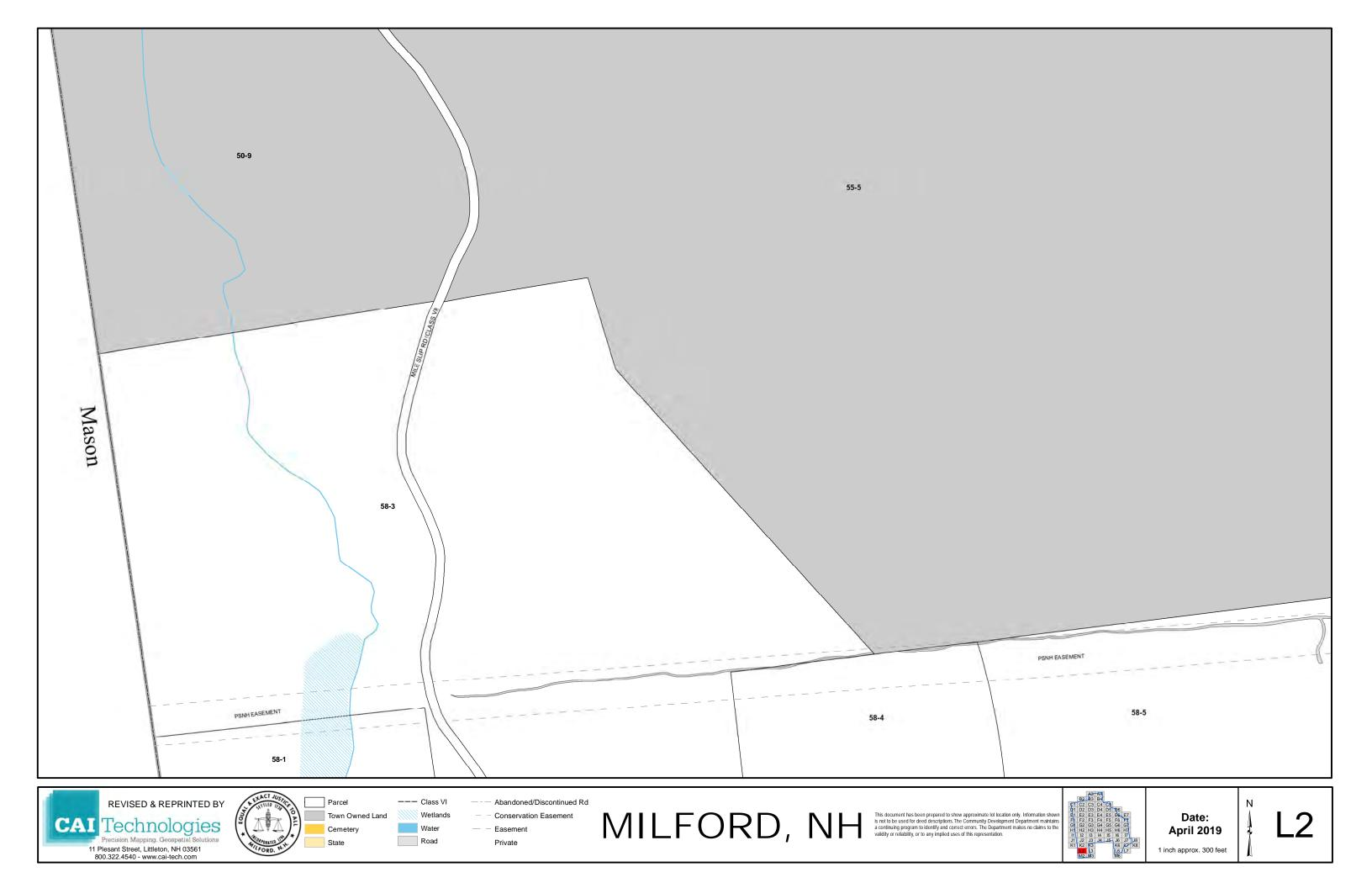




Date: April 2019


1 inch approx. 300 feet

K8





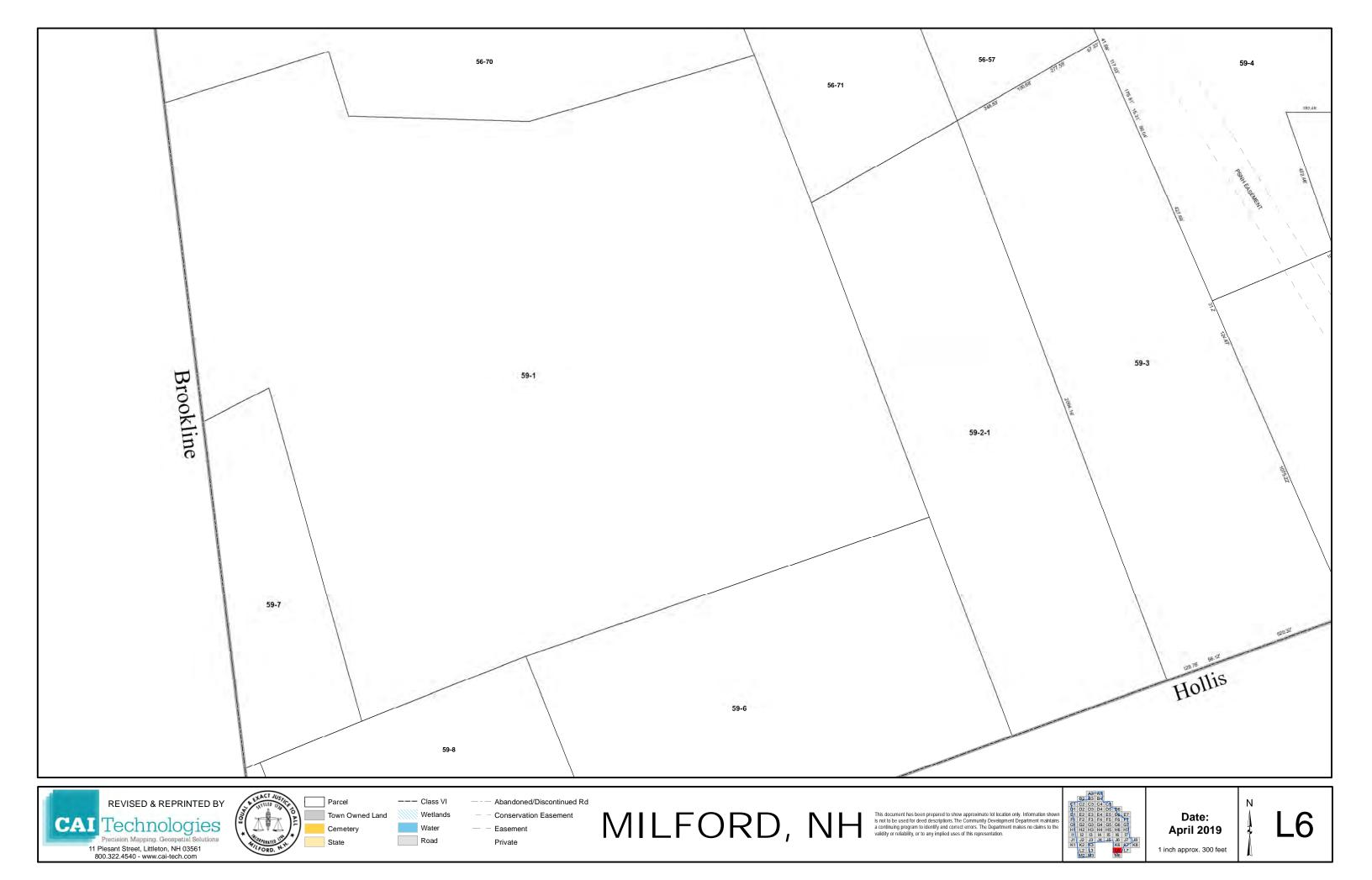




This document has been prepared to show approximate lot location only. Information shown is not to be used for deed descriptions. The Community Development Department maintains a continuing program to identify and correct errors. The Department makes no claims to the validity or reliability, or to any implied uses of this representation.




Date: April 2019







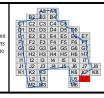




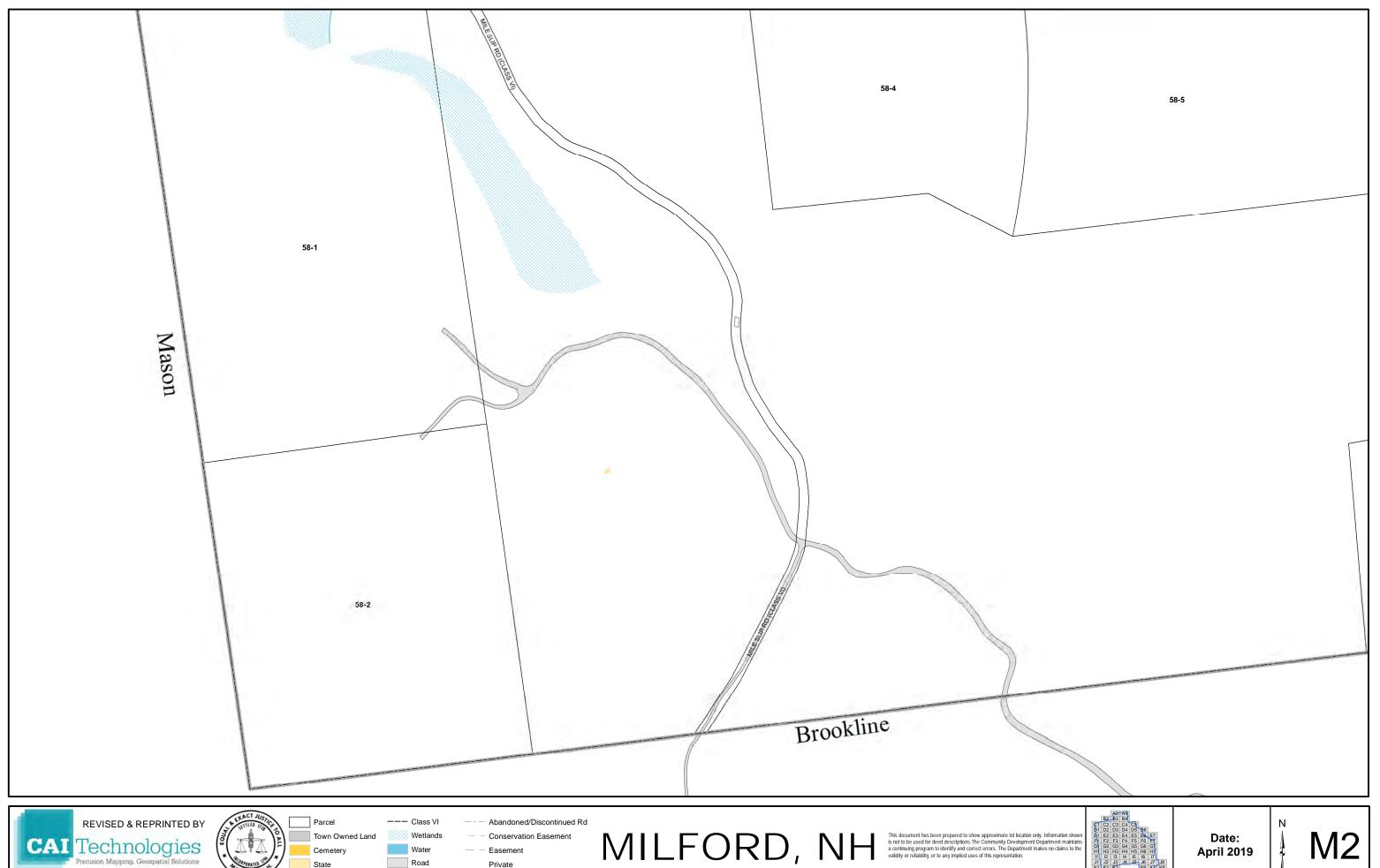
 Conservation Easement Easement








Date: April 2019












April 2019

1 inch approx. 300 feet

M2









Conservation Easement

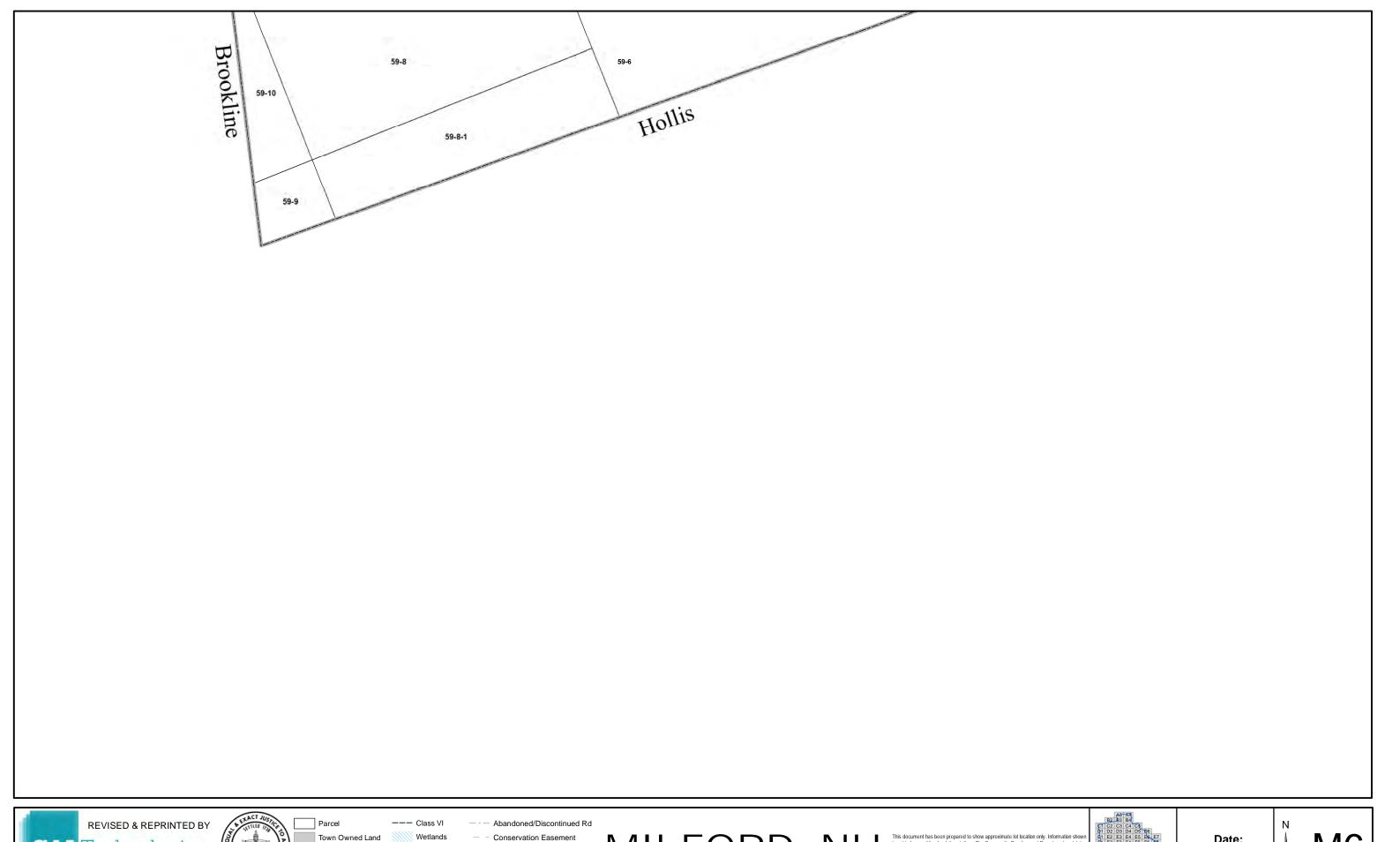
Private








Date: April 2019









Easement

Private







Date: April 2019

1 inch approx. 300 feet

M6